RESOLUTION NO. 565

A RESOLUTION DECLARING THE CITY OF WILSONVILLE'S INTENTION AND DETERMINATION OF NECESSITY TO ENTER UPON AND APPROPRIATE LAND AND PROPERTY FOR THE BOBERG ROAD RECONSTRUCTION AND UTILITY IMPROVEMENTS LOCAL IMPROVEMENT DISTRICT NO. 7; HEREINAFTER REFERRED TO AS LID #7; AND RELATED STREET RIGHTS-OF-WAY AND UTILITY EASEMENTS.

WHEREAS, under and by virtue of the laws of the State of Oregon, the City of Wilsonville is duly authorized and empowered to establish, locate, construct, lay out, widen, maintain, and repair roads, streets and highways and to establish, construct, lay out, extend, replace, operate, maintain and repair sanitary sewer, storm drain sewer and water utility systems as in the judgment of City Council are necessary and proper for the City; and

WHEREAS, under and by virtue of the laws of the State of Oregon, the City of Wilsonville is duly authorized and may acquire, purchase, enter upon and appropriate land for and in connection with establishing, locating, constructing, laying out, widening, maintaining, and repairing roads, streets and highways in the City of Wilsonville and may acquire, purchase, enter upon

RESOLUTION NO. 565 CB-R-227-86 PAGE 1 OF 5

and appropriate land and property for or in connection with establishing, constructing, laying out, extending, replacing, operating, maintaining and repairing sanitary sewer, storm drain sewer and water utility systems as in the judgment of City Council are necessary and proper to exercise its powers; and

WHEREAS, for the health, safety, benefit, and general welfare of the public, the City of Wilsonville plans to locate, lay out, widen, construct, maintain and repair Boberg Road and Barber Street and to locate, lay out, construct, extend, operate, maintain and repair the City's sanitary, sewer, storm drainage sewer, water utilities, sidewalks, curbs, streets and other utilities in conjunction with LID #7 in the City of Wilsonville; and

WHEREAS, staff has been corresponding with the property owners listed in Exhibit "A", Exhibit "B" and Exhibit "C" to obtain approvals for the necessary street dedications and easements for construction of LID #7 and to date have not received such documents.

NOW, THEREFORE, IT IS HEREBY RESOLVED BY THE CITY OF WILSONVILLE THAT:

1. The City of Wilsonville does hereby find and declare that it is needed and required for the location, construction, laying out, widening, maintaining and repairing of

RESOLUTION NO. 565 CB-R-227-86

PAGE 2 OF 5

Boberg Road and Barber Street and for the construction, laying out, extension, replacement, operation, maintenance and repair of the City's sanitary sewer, storm drainage sewer, water utilities system, sidewalks, curbs, streets, and other utilities, to enter upon and appropriate the land and property and interest therein, more particularly set forth and described in Exhibit "A", Exhibit "B" and Exhibit "C", attached herein, and by reference incorporated herein.

2. The location, laying out, widening, construction, maintaining and repairing of Boberg Road and Barber Street and the location, construction, laying out, extension, replacement, operation, maintenance and repair of the City's sanitary sewer, storm drainage sewer, water utilities system, sidewalks, curbs, streets and other utilities for which the land and property and interest therein as described in Exhibit "A", Exhibit "B", and Exhibit "C", attached hereto and by reference incorporated herein, is required, and is being taken, if necessary, in the public interest, is necessary to protect the full use and enjoyment by the public of Boberg Road and Barber Street, and the road and the aforementioned utility systems have been planned, designed, located and will be constructed in a manner that will be most compatible with the greatest public benefit and the least private injury or damage.

RESOLUTION NO. 565 CB-R-227-86 PAGE 3 OF 5

3. The City of Wilsonville and its attorneys be, and they are hereby authorized, to attempt to agree with the owners and other persons and interest in the land, property and interest therein described in Exhibit "A", Exhibit "B" and Exhibit "C", attached hereto and by reference incorporated herein, as to the compensation to be paid for the appropriation of the property and, in the event that no satisfactory agreement can be reached, then the attorneys for the City of Wilsonville be, and the same are hereby directed and authorized to commence and prosecute to the final determination of such proceedings as may be necessary to acquire the land and property and interest therein and that, upon the filing of such proceedings, possession of the land and property and interest therein may be taken immediately.

4. Upon the trial of any suit or action instituted to acquire the land and property or any interests therein, the attorneys acting for and on behalf of the City of Wilsonville be and hereby are authorized to make such stipulation, agreement or admission as in their judgment may be for the best interest for the City of Wilsonville.

5. In order to protect the health, safety and welfare of the public, an emergency exists, and it is necessary that no undue delay be encountered in obtaining access to and possession of the land, property and interests therein described in Exhibit

RESOLUTION NO. 565 CB-R-227-86 PAGE 4 OF 5

"A", Exhibit "B" and Exhibit "C" in order to establish and implement the aforementioned Boberg Road and Barber Street and utility systems and improvements and, therefore, this resolution shall be in force and effect from and after its passage by the City Council.

ADOPTED by the City Council of the City of Wilsonville at a regular meeting thereof this 16th day of June, 1986, and filed with the Wilsonville City Recorder this same date.

A. G. MEYER, Mayor

ATTEST:

VERA A. ROJAS, City Recorder

RESOLUTION NO. 565

PAGE 5 OF 5

CB-R-227-86

P.O. Box 220 / Wilson 503 / 682 0: <u>Mr. Doug Bean</u>		March 13, 1986 DOUG HEAN LID #7	JOB HO
610 S.W. Broad	way #210		
Portland, OR	97205		
	•		·····
WE ARE SENDING YO Shop drawings Copy of lette	Prints [separate cover via PlansSamplesS	the following pecifications
COPIES DATE NO .		DESCRIPTION	
	STREET DEDICATION		
_1	STREET CONSTRUCTION & F	PUBLIC UTILITY FASEMENT	
	Approved as submit Approved as noted Returned for correct comment X For Signature	ctions Return correcte	for approval for distribution d prints
For Bids Due		Prints returned after loan to us ville is in the process of c	ampleting fin
Name and Address of the Owner	فاسترجعها والمراجع والمكافة المكافرة والمكافية المتكرية المتكافية المتكافية أستجمع ومراجع والمراجع والمراجع والهدا	m & Utility Improvements.	فللقبض وجريبا فالمتحية المالي فيستجر ويشتر ويسران والمالي البري
eduled for May, 19	86. In order to proceed	in a timely manner, the att	ached document
t be reviewed and	السامية ويبرجين وجدا معني ويردان الناكية ويرجو بمواجع بالارتيان المتكوا المتني مواجعتها والمتكر فالسروي ويرجو	and each signature must be : you have any questions, ple	
a second a second s	α we for orrevering. IT	you have any questions, pie	ane rourare H

STREET DEDICATION FOR: L.I.D. No. 7 - Boberg Road

KNOW ALL PERSONS BY THESE PRESENTS that Douglas L. Bean, James A. Flynn, Harvey H. Hatfeld, Donald F. Bean and Mary Alice Bean, hereinafter referred to as "Grantor(s)" does hereby dedicate to the City of Wilsonville and its assigns for the use of the Public as Public Way, Street and Road, forever, certain real property located in the City of Wilsonville, County of Clackamas, and State of Oregon that is more particularly bounded and described as follows:

> SEE EXHIBIT "A" (2 Pages) attached hereto, and incorporated by reference as if fully set forth herein

TO HAVE AND TO HOLD the above described and dedicated premises unto the City of Wilsonville for the Public forever for the uses and purposes herein above mentioned; provided, however, in the event said premises is not used or ceases to be used for public purpose, the premises shall revert to the Grantor(s).

The true and actual consideration paid for the transfer, stated in terms of dollars, is \$_____

IN WITNESS WHEREOF, the Grantor(s) does hereunto set his hand this _____ day of _____

GRANTOR(S):

ł

GRANTOR(S):

Signature

Signature

Signature

Signature

Signature

(

STATE OF OREGON)	
Olyshan a Courter) 35	
Clackamas County		
	, 19	
Personally appeared	the shove name	đ
and acknowledged the	foregoing ins	trument to be their voluntary act and de
		NOTARY FUBLIC OF OREGON
		My Commission Expires:
		Ry Commission Expires.
STATE OF OREGON)	
) ss	
Clackamas County)	
	. 19	
	and the second sec	
Personally appeared	the above name	d
Personally appeared and acknowledged the	the above name foregoing ins	d
Personally appeared and acknowledged the	the above name foregoing ins	d
Personally appeared and acknowledged the	the above name foregoing ins	trument to be their voluntary act and de
Personally appeared and acknowledged the	the above name foregoing ins	d
Personally appeared and acknowledged the	the above name foregoing ins	trument to be their voluntary act and de
Personally appeared and acknowledged the	the above name foregoing ins	trument to be their voluntary act and de
Personally appeared and acknowledged the	the above name foregoing ins	trument to be their voluntary act and de
Personally appeared and acknowledged the STATE OF OREGON	the above name foregoing ins	trument to be their voluntary act and de
and acknowledged the STATE OF OREGON	the above name foregoing ins)) ss	trument to be their voluntary act and de
and acknowledged the	e foregoing ins)	trument to be their voluntary act and de
and acknowledged the STATE OF OREGON Clackamas County	e foregoing ins)	trument to be their voluntary act and de
and acknowledged the STATE OF OREGON Clackamas County	<pre>e foregoing ins)) \$5) , 19</pre>	trument to be their voluntary act and de NOTARY PUBLIC OF OREGON My Commission Expires:
and acknowledged the STATE OF OREGON Clackamas County Personally appeared	<pre> foregoing ins) ss) ss</pre>	trument to be their voluntary act and de NOTARY PUBLIC OF OREGON My Commission Expires:
and acknowledged the STATE OF OREGON Clackamas County Personally appeared	<pre> foregoing ins) ss) ss</pre>	trument to be their voluntary act and de NOTARY PUBLIC OF OREGON My Commission Expires:
and acknowledged the STATE OF OREGON Clackamas County Personally appeared	<pre> foregoing ins) ss) ss</pre>	trument to be their voluntary act and den NOTARY PUBLIC OF OREGON My Commission Expires:

Street Dedication - Page 2

:

(

ě.

•		
tate of Oregon)	
lackamas County)	
	, 19	
nd acknowledged t	he foregoin	g instrument to be their voluntary act and deed
nd acknowledged t	a the Above he foregoin,	g instrument to be their voluntary act and deed
nd acknowledged t	a the foregoin,	g instrument to be their voluntary act and deed. NOTARY FUBLIC OF OREGON
ind acknowledged t	he foregoin,	g instrument to be their voluntary act and deed.
tate of Oregon Lackamas County))))))))))))))	g instrument to be their voluntary act and deed. NOTARY FUBLIC OF OREGON

NOTARY PUBLIC OF OREGON

My Commission Expires:

. .

2

Approved as to form this day of, 19	Approved as to Legal Description this day of, 19
BY:	BY:
City Attorney	Public Works Director

Accepted on behalf of the City of Wilsonville, Oregon, this _____ day of

_____, 19 _____.

BY:

• • •

;

Mayor

ATTESTED TO:

DEANNA J. THOM, CITY RECORDER

DATE

Ĺ

Ļ

After recording, return to:

City Recorder City of Wilsonville P.O. Box 220 Wilsonville, OR 97070

Street Dedication - Page 4

EXHIBIT "A" Page 1 of 2

RIGHT-OF-WAY ACQUISITION DESCRIPTION Tax Lot 1400 Map 3-1W-14A

A parcel of land in the west one-half (1/2) of the northeast one-quarter (1/4) of Section 14, Township 3 South, Range 1 West, Willamette Meridian, City of Wilsonville, Clackamas County, Oregon, more particularly described as being that portion of the tract of land described in Fee No. 79-22856 (deed) of the Clackamas County deed Records (Tax Lot 1400, Map 3-1W-14A), which falls between a center line and a line 37.5 feet northerly at right angles and parallel to said center line, said center line described as follows:

BEGINNING at a point on the south line of the northeast one-quarter of Section 14, Township 3 South, Range 1 West, Willamette Meridian, and on the west line of Interstate Highway No. 5 that is S 89 deg. 46'58" W 1420.177 feet from the east one-quarter (1/4) corner of said Section 14; thence S 89 deg. 46'58" W along the center line 1224.778 feet to a point that is the legal center of said Section 14 and the end of said center line.

Except that portion lying within existing County road No. 1571 (a one-half width of 30 feet north of the east-west center line of Section 14).

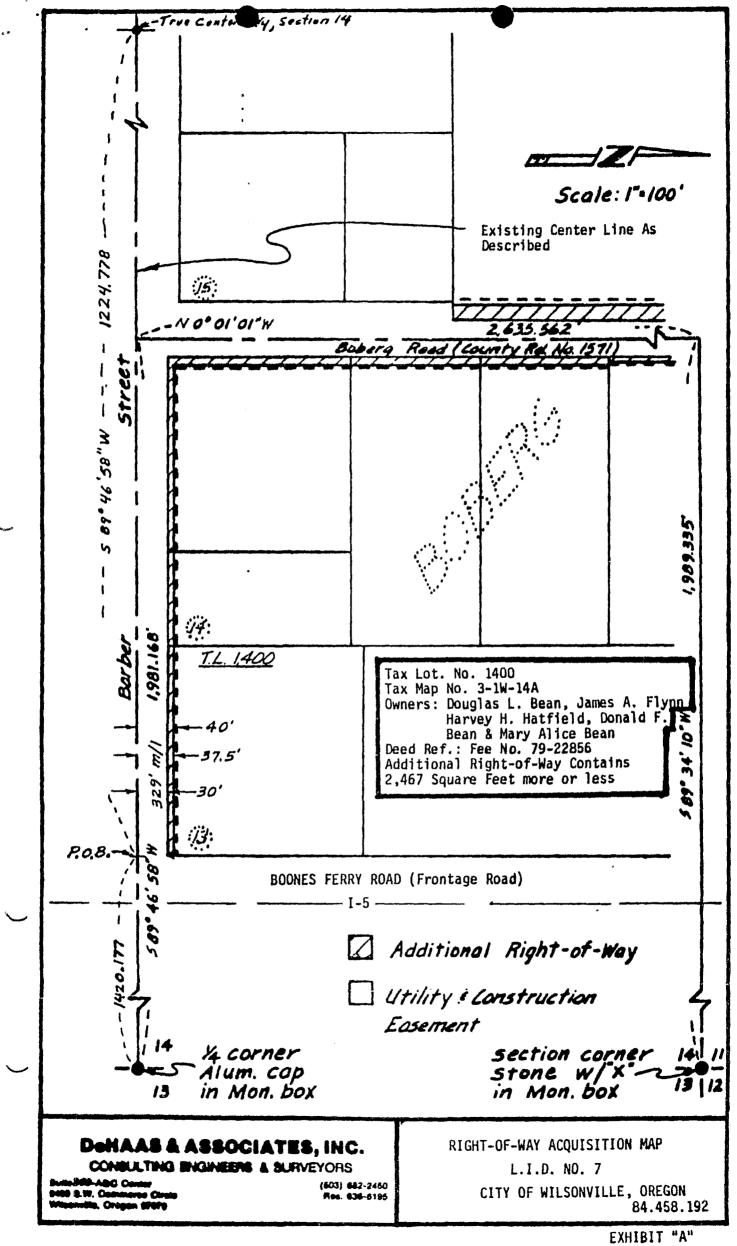
Basis of Bearing - Clackamas County Survey LP-064.

2/17/86 CRC 84.458.192

[

3

458DESC.F17(P7)



Page 2 of 2

STREET CONSTRUCTION AND PUBLIC UTILITY EASEMENT

THIS INDENTURE WITNESSETH, THAT Douglas L. Bean, James A. Flynn, Harvey H. Hatfeld, Donald F. Bean and Mary Alice Bean (Grantors), for the consideration of (Dollars) to ______ paid, and of the mutual covenants herein contained, do hereby grant and convey unto the City of Wilsonville, Oregon (Grantee) right-of-way and easement for street construction and public utilities over and across the following described real property:

SEE EXHIBIT "B" (2 pages) attached hereto, and incorporated by reference as if fully set forth herein.

TO HAVE AND TO HOLD the above described right-of-way unto said grantee in accordance with the conditions and covenants as follows:

(1) The grantee, through its officers, employees and agents, shall have the right to enter upon said lands in such a manner and at such times from this date as may be reasonably necessary for the purpose of street construction and of constructing, building, patrolling, replacing and maintaining thereon a public utilities along said right-of-way for the conveyance of water lines, electric power, telephone or T.V. cable, including such renewals, repairs, replacements and removals as may be from time to time required. Said right shall be perpetual so long as grantee shall operate a public utility for said purposes as herein provided.

(2) Immediately after any construction or repair of said public utility, the surface of the ground shall be restored equal to its original condition so that the grantors and their successors in interest shall have the free and unobstructed use thereof, subject to rights of grantee herein provided.

(3) Grantee will make no unreasonable interference with such use of the surface of said land by grantors and their successors in interest.

(4) Grantors and their successors in interest will not be responsible for damage by others to said public utilities.

(5) Grantee will indemnify and hold harmless the Grantors, their heirs and assigns from claims or injury to person or property as a result of the negligence of the Grantee, its agents or employees in the construction, operations or maintenance of said public utility.

GRANTORS :	GRANTORS :
Signature	Signature
Signature	Signature
	Signature
Approved as to form this day of, 19	Approved as to legal description this day of, 19
try of Wilsonville, Oregon	City of Wilsonville, Oregon
City Attorney	Public Works Director
Accepted on behalf of the City of Wi	
Accepted on behalf of the City of Wi , 19 MAYOR .	
Accepted on behalf of the City of Wi , 19, MAYOR . ATTESTED TO:	
Accepted on behalf of the City of Wi , 19 MAYOR . ATTESTED TO: DEANNA J. THOM, CITY RECORDER	

Street Construction & Public Utility Easement - Page 2

1

i,

(

STATE OF OREGON)	
Clackanas County) 85	
	10	
	, 19	
Personally appeared and acknowledged the	the above name foregoing ins	d trument to be their voluntary act and deed.
		NOTARY PUBLIC OF OREGON
		My Commission Expires:
STATE OF OREGON)	
Clackamas County) \$5	
OTHORMULA COULTRY	/	
	, 19 the above name	đ
		d trument to be their voluntary act and deed.
		d trument to be their voluntary act and deed. NOTARY PUBLIC OF OREGON
Personally appeared and acknowledged the		NOTARY PUBLIC OF OREGON
Personally appeared and acknowledged the		NOTARY PUBLIC OF OREGON
	the above name foregoing ins	NOTARY PUBLIC OF OREGON
Personally appeared and acknowledged the STATE OF OREGON Glackamas County	the above name foregoing ins	NOTARY PUBLIC OF OREGON
Personally appeared and acknowledged the STATE OF OREGON Clackamas County	the above name foregoing ins)) ss) ., 19	NOTARY PUBLIC OF OREGON My Commission Expires:
Personally appeared and acknowledged the STATE OF OREGON Clackamas County Personally appeared	the above name foregoing ins)) ss) , 19 the above name	NOTARY PUBLIC OF OREGON My Commission Expires:
Personally appeared and acknowledged the STATE OF OREGON Clackamas County Personally appeared	the above name foregoing ins)) ss) , 19 the above name	NOTARY PUBLIC OF OREGON My Commission Expires:
Personally appeared and acknowledged the STATE OF OREGON Clackamas County Personally appeared	the above name foregoing ins)) ss) , 19 the above name	NOTARY PUBLIC OF OREGON My Commission Expires: d trument to be their voluntary act and deed.
Personally appeared and acknowledged the STATE OF OREGON Clackamas County Personally appeared	the above name foregoing ins)) ss) , 19 the above name	NOTARY PUBLIC OF OREGON My Commission Expires:

.

Street Construction & Public Utility Easement - Page 3

ĺ

R.

۰, ۲

(

ļ

e de la companya de l		
STATE OF OREGON	>	
lackamas County) 55	
	, 19	
Personally appeared	the above name	ad
		strument to be their voluntary act and deed.
		NOTARY PUBLIC OF OREGON
		My Commission Expires:
STATE OF OREGON	·)	
) #5	
Tackamag County		
Clackamas County)	
Clackamas County) , 19	
Personally appeared	the above name	ed
Personally appeared	the above name	ed
Personally appeared	the above name	strument to be their voluntary act and deed.
Personally appeared	the above name	NOTARY PUBLIC OF OREGON
Personally appeared	the above name	strument to be their voluntary act and deed.
Personally appeared	the above name	NOTARY PUBLIC OF OREGON
Personally appeared and acknowledged the	the above name	NOTARY PUBLIC OF OREGON
Personally appeared and acknowledged the STATE OF OREGON	the above name foregoing ins	NOTARY PUBLIC OF OREGON
Personally appeared and acknowledged the STATE OF OREGON Clackamas County	the above name foregoing ins	NOTARY PUBLIC OF OREGON
Personally appeared and acknowledged the STATE OF OREGON Clackamas County Personally appeared	the above name foregoing ins)) ss) , 19 the above name	NOTARY PUBLIC OF OREGON My Commission Expires:
Personally appeared and acknowledged the STATE OF OREGON Clackamas County Personally appeared	the above name foregoing ins)) ss) , 19 the above name	NOTARY PUBLIC OF OREGON My Commission Expires:
Personally appeared and acknowledged the STATE OF OREGON Clackamas County Personally appeared and acknowledged the	the above name foregoing ins)) ss) , 19 the above name	NOTARY PUBLIC OF OREGON My Commission Expires:
Personally appeared and acknowledged the STATE OF OREGON Clackamas County Personally appeared	the above name foregoing ins)) ss) , 19 the above name	NOTARY PUBLIC OF OREGON My Commission Expires:

Street Construction & Public Utility Easement - Page 4

(

EXHIBIT "B" Page 1 of 2

UTILITIES AND CONSTRUCTION EASEMENT Tax Lot 1400 Map 3-1W-14A

A parcel of land in the west one-half (1/2) of the northeast one-quarter (1/4) of Section 14, Township 3 South, Range 1 West, Willamette Meridian, City of Wilsonville, Clackamas County, Oregon, more particularly described as being that portion of the tract of land described in Fee No. 79-22856 (deed) of the Clackamas County deed Records (Tax Lot 1400, Map 3-1W-14A), which falls between a line 40 feet northerly at right angles and parallel to a center line and a line 37.5 feet northerly at right angles and parallel to said center line, said center line described as follows:

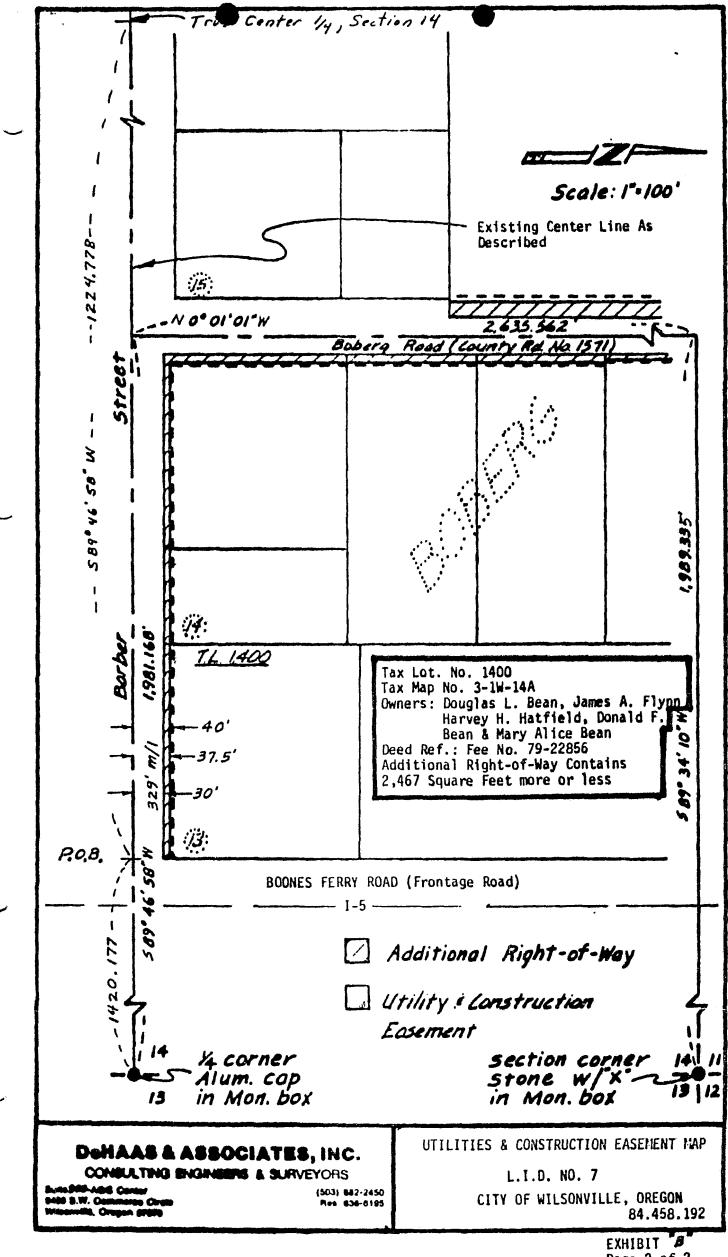
BEGINNING at a point on the south line of the northeast one-quarter of Section 14, Township 3 South, Range 1 West, Willamette Meridian, and on the west line of Interstate Highway No. 5 that is S 89 deg. 46'58" W 1420.177 feet from the east one-quarter (1/4) corner of said Section 14; thence S 89 deg. 46'58" W along the center line 1224.778 feet to a point that is the legal center of said Section 14 and the end of said center line.

Basis of Bearing - Clackamas County Survey LP-064.

2/17/86 CRC 84.458.192

• - .

458DESC.F17(P19)



Page 2 of 2

P.O.E			IVILLE le, Oregon 97070	L'ELL	ch 13, 1986	CH BOL
	50	03 / 682-1	011	HOC	SE LODGE #1598	
		odge #15	98		#7	
	P.O. BO: Wilsonv	<u>x 475</u> ille, OR	97070			
	1110011					
			-			
	H IT MAY			-		<u>_</u>
ы Г	E ARE SEN	DING YOU Trawings	X Attached Prints	Under separate ci	Samples	the folowing Specifications
Ĺ		f letter	Change order			
COPIE	S DATE	HO .	,,,,,,,,,,,,,,,,,,,,,,,,,,,,,,,,,,,,,	DESCR	IPTION	
1			STREET DEDICATIO	N - Moose Lode	e. Richard & Jea	anne Messineham
1			STREET CONSTRUCT			
		_/				
					<u></u>	
		{}	• 			
		+				
		1		<u></u>		
	ARE TRANS	MITTED as	checked below:			
THESE		•	Approved as	s submitted		oples for approval des for distribution
THESE	For ap		provide a contract of the second seco	S HOLEG		rected prints
THESE	For yo	ur use yested	Returned for	or corrections		
THESE	For yo As req	yested view and c	comment [X] For Si	gnature		
THESE	For yo As req	yes ted	comment [X] For Si	gnature	urned after loan to	15
EMARK	For yo As req For re For Bi S: <u>The</u>	uested view and c ds Due City of	Wilsonville is i	n the process of	urned after loan to	inal plans for
EMARK	For yo As req For re For Bi S: <u>The</u> #7, Bot	uested view and c ds Due <u>City of</u> Derg Road	Wilsonville is i d Reconstruction	n the process of Utility Impro	urned after loan to of completing fi ovements. Const	inal plans for ruction is
EMARK .I.D.	For yo As req For re For Bi S: The #7, Bot led for	uested view and c ds Due <u>City of</u> Derg Road May, 194	Wilsonville is i	gnature Prints retain n the process of & Utility Impro- proceed with co	urned after loan to of completing fi ovements. Const onstruction in a	inal plans for ruction is timely manner

CUPY TO: ______ VIII ~_____

SIGNED: Jarry R. Blanchard

;

STREET DEDICATION FOR: L.I.D. No. 7 - Boberg Road

KNOW ALL PERSONS BY THESE PRESENTS that the Wilsonville Loyal Order of Moose #1598, an Oregon corporation - a non-profit charitable organization (Buyer); C.L. Weis, Richard Massinghan and Jeanne A. Massinghan (Sellers) hereinafter referred to as "Grantor(s)", does hereby dedicate to the City of Wilsonville and its assigns for the use of the Public as Public Way, Street and Road, forever, certain real property located in the City of Wilsonville, County of Clackamas, and State of Oregon, that is more particularly bounded and described as follows:

> SEE EXHIBIT "A" (3 Pages) attached hereto, and incorporated by reference as if fully set forth herein

TO HAVE AND TO HOLD the above described and dedicated premises unto the City of Wilsonville for the Public forever for the uses and purposes herein above mentioned; provided, however, in the event said premises is not used or ceases to be used for public purpose, the premises shall revert to the Grantor(s).

The true and actual consideration paid for the transfer, stated in terms of dollars, is _____.

IN WITNESS WHEREOF, the Grantor(s) does hereunto set his hand this _____ day of _____.

GRANTOR(S):

GRANTOR(S):

Signature

t

Signature

Signature

Title

Signature

Duly Authorized Representative of

STATE OF OREGON)	
) 25	
Clackamas County)	
	, 19	
a duly authorized r	epresentative o	d f trument to be their voluntary act and deed.
	•	NOTARY PUBLIC OF OREGON
		My Commission Expires:
	,	
STATE OF OREGON) 25	
Clackamas County	5	·
	. 19	
C	······································	
Personally appeared	the above name e foregoing ins	d
and acknowledged th		
and acknowledged th		NOTARY PUBLIC OF OREGON
and acknowledged th		
and acknowledged th STATE OF OREGON)	
STATE OF OREGON)) 55	
STATE OF OREGON Clackamas County	>	
STATE OF OREGON Clackamas County)) \$\$)	NOTARY PUBLIC OF OREGON My Commission Expires:

• •

1

NOTARY PUBLIC OF OREGON

My Commission Expires: _____

	75
STATE OF OREGON)	
Clackamas County)	
. 19	
Personally appeared the above named and acknowledged the foregoing instru	ment to be their voluntary act and deed.
	· · · ·
	NOTARY PUBLIC OF OREGON
	My Commission Expires:
Approved as to form this day	Approved as to Legal Description this day of, 19
BY:	BY:
City Attorney	Public Works Director
BY: Mayor	
ATTESTED TO:	
DEANNA J. THOM, CITY RECORDER	
DATE	
After recording, return to:	
City Recorder City of Wilsonville P.O. Box 220	
Wilsonville, OR 97070	
	-
	-

Street Dedication - Page 3

(

EXHIBIT "A" Page 1 of 3

RIGHT-OF-WAY ACQUISITION DESCRIPTION Tax Lot 1500 Map 3-1W-14A

1

Two parcels of land in the west one-half (1/2) of the northeast one-quarter (1/4) of Section 14, Township 3 South, Range 1 West, Willamette Meridian, City of Wilsonville, Clackamas County, Oregon, more particularly described as follows:

PARCEL 1 - Being that portion of the tract of land described in Fee No. 83-7400 (contract) of the Clackamas County Records (Tax Lot 1500, Map 3-1W-14A), which falls between a center line and a line 37.5 feet northerly at right angles and parallel to said center line, said center line described as follows:

BEGINNING at a point on the south line of the northeast one-quarter of Section 14, Township 3 South, Range 1 West, Willamette Meridian, and on the west line of Interstate Highway No. 5 that is S 89 deg. 46'58" W 1420.177 feet from the east one-quarter (1/4) corner of said Section 14; thence S 89 deg. 46'58" W along the center line 1224.778 feet to a point that is the legal center of said Section 14 and the end of said center line.

Except that portion lying within existing County road No. 1571 (a one-half width of 30 feet north of the east-west center line of Section 14).

PARCEL 2 - Being that portion of the tract of land described in Fee No. 83-7400 (contract) of the Clackamas County Records (Tax Lot 1500, Map 3-1W-14A), which falls between a center line and a line 30 feet easterly at right angles and parallel to said center line, said center line described as follows:

BEGINNING at a point on the south line of the northeast one-quarter of Section 14, Township 3 South, Range 1 West, Willamette Meridian, that is

RIGHT-OF-WAY ACQUISITION DESCRIPTION Tax Lot 1500

EXHIBIT "A" Page 2 of 3

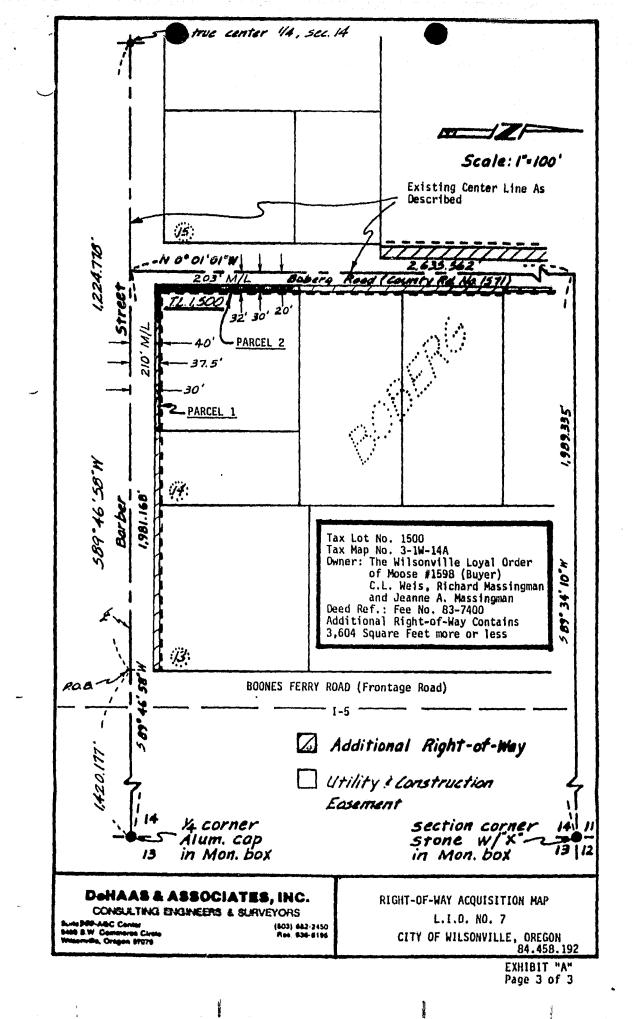
S 89 deg. 46'58" W 1981.168 feet from the east one-quarter corner of said Section 14, thence N 0 deg. 01'01" W along the center line 2635.562 feet to the end of said center line that is S 89 deg. 34'10" W 1989.335 feet from the northeast corner of said Section 14 and N 89 deg. 34'10" E 659.780 feet from the north one-quarter (1/4) corner of said Section 14.

Except that portion lying within existing County Road No. 1571 (a 40-foot wide road).

Basis of Bearing - Clackamas County Survey LP-064.

2/17/86 CRC 84.458.192

458DESC.F17.(P9)



STREET CONSTRUCTION AND PUBLIC UTILITY EASEMENT

1

THIS INDENTURE WITNESSETH. THAT the Wilsonville Loyal Order of Moose #1598, an Oregon corporation - a non-profit charitable organization (Buyer); C.L. Weis. Richard Massinghan and Jeanne A. Massinghan (Sellers) (Grantors) for the consideration of _______ (Dollars) to ______ paid, and of the mutual covenants herein contained, do hereby grant and convey unto the City of Wilsonville, Oregon (Grantee), right-of-way and easement for street construction and public utilities over and across the following described real property:

> SEE EXHIBIT "B" (3 pages) attached hereto, and incorporated by reference as if fully set forth herein.

TO HAVE AND TO HOLD the above described right-of-way unto said grantee in accordance with the conditions and covenants as follows:

(1) The grantee, through its officers, employees and agents, shall have the right to enter upon said lands in such a manner and at such times from this date as may be reasonably necessary for the purpose of street construction and of constructing, building, patrolling, replacing and maintaining thereon a public utilities along said right-of-way for the conveyance of water lines, electric power, telephone or T.V. cable, including such renewals, repairs, replacements and removals as may be from time to time required. Said right shall be perpetual so long as grantee shall operate a public utility for said purposes as herein provided.

(2) Immediately after any construction or repair of said public utility, the surface of the ground shall be restored equal to its original condition so that the grantors and their successors in interest shall have the free and unobstructed use thereof, subject to rights of grantee herein provided.

(3) Grantee will make no unreasonable interference with such use of the surface of said land by grantors and their successors in interest.

(4) Grantors and their successors in interest will not be responsible for damage by others to said public utilities.

(5) Grantee will indemnify and hold harmless the Grantors, their heirs and assigns from claims or injury to person or property as a result of the negligence of the Grantee, its agents or employees in the construction, operations or maintenance of said public utility.

Street Construction & Public Utility Easement - Page 1

of,	
GRANTOR(S):	GRANTOR(S):
Signature	Signature
Signature	Title
Signature	Duly Authorized Representative of
STATE OF OREGON)	
Clackamas County)	
in and for said County and St	, 19, before me, a notary public ate, personally appeared the above named , who being duly sworn is the (Title)
of	(Title) (Name of Business), g instrument to be their voluntary act and deed.

NOTARY PUBLIC OF OREGON

My Commission Expires:_____

Street Construction & Public Utility Easement - Page 2

STATE OF OREGON) ==	
Clackamas County	>	
	, 19	
Personally appeared and acknowledgd the	the above foregoing	named
		NOTARY FUBLIC OF OREGON
		My Commission Expires:
STATE OF OREGON)) 55	
Clackamas County	5	
	, 19	_
Personally appeared and acknowledgd the	the above	named instrument to be their voluntary act and deed.
Personally appeared and acknowledgd the	the above	named
Personally appeared and acknowledgd the	the above	Instrument to be their voluntary act and deed. NOTARY PUBLIC OF OREGON
and acknowledgd the	the above	Instrument to be their voluntary act and deed. NOTARY PUBLIC OF OREGON
and acknowledgd the STATE OF OREGON	the above	instrument to be their voluntary act and deed.
and acknowledgd the STATE OF OREGON	the above foregoing)) ss)	instrument to be their voluntary act and deed. NOTARY PUBLIC OF OREGON My Commission Expires:
and acknowledgd the STATE OF OREGON Clackamas County	the above foregoing) ss) , 19	instrument to be their voluntary act and deed. NOTARY PUBLIC OF OREGON My Commission Expires:
and acknowledgd the STATE OF OREGON Clackamas County	the above foregoing) ss) , 19	instrument to be their voluntary act and deed. NOTARY PUBLIC OF OREGON My Commission Expires:

Street Construction & Public Utility Easement - Page 3

• • •

•

Ť

Approved as to form this day of, 19	Approved as to legal description this day of, 19
City of Wilsonville, Oregon	City of Wilsonville, Oregon

_, 19____.

MAYOR

· .

{

ATTESTED TO:

DEANNA J. THOM, CITY RECORDER

DATE

After recording, return to:

City Recorder City of Wilsonville P.O. Box 220 Wilsonville, OR 97070

Street Construction & Public Utility Easement - Page 4

EXHIBIT "B" Page 1 of 3

UTILITIES AND CONSTRUCTION EASEMENT Tax Lot 1500 Map 3-1W-14A

Two parcels of land in the west one-half (1/2) of the northeast one-quarter (1/4) of Section 14, Township 3 South, Range 1 West, Willamette Meridian, City of Wilsonville, Clackamas County, Oregon, more particularly described as follows:

PARCEL 1 - Being that portion of the tract of land described in Fee No. 83~ 7400 (contract) of the Clackamas County Records (Tax Lot 1500, Map 3-1W-14A), which falls between a line 40 feet northerly at right angles and parallel to a center line and a line 37.5 feet northerly at right angles and parallel to said center line, said center line described as follows:

BEGINNING at a point on the south line of the northeast one-quarter of Section 14, Township 3 South, Range 1 West, Willamette Meridian, and on the west line of Interstate Highway No. 5 that is S 89 deg. 46'58" W 1420.177 feet from the east one-quarter (1/4) corner of said Section 14; thence S 89 deg. 46'58" W along the center line 1224.778 feet to a point that is the legal center of said Section 14 and the end of said center line.

PARCEL 2 - Being that portion of the tract of land described in Fee No. 83-7400 (contract) of the Clackamas County Records (Tax Lot 1500, Map 3-1W-14A), which falls between a line 32 feet easterly at right angles and parallel to a center line and a line 30 feet easterly at right angles and parallel to said center line, said center line described as follows:

BEGINNING at a point on the south line of the northeast one-quarter of Section 14, Township 3 South, Range 1 West, Willamette Meridian, that is

UTILITIES & CONSTRUCTION EASEMENT Tax Lot 1500

EXHIBIT "B" Page 2 of 3

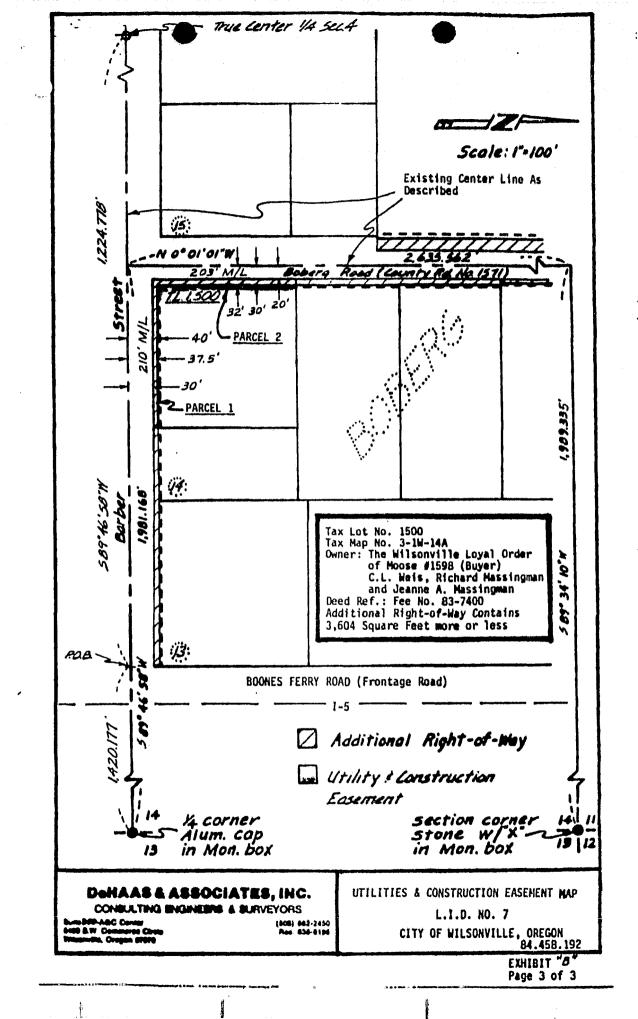
S 89 deg. 46'58" W 1981.168 feet from the east one-quarter corner of said Section 14, thence N 0 deg. 01'01" W along the center line 2635.562 feet to the end of said center line that is S 89 deg. 34'10" W 1989.335 feet from the northeast corner of said Section 14 and N 89 deg. 34'10" E 659.780 feet from the north one-quarter (1/4) corner of said Section 14.

Except that portion lying within existing County Road No. 1571 (a 40-foot wide road).

Basis of Bearing - Clackamas County Survey LP-064.

2/17/86 CRC 84.458.192

458DESC.F17(P17)



	LETTER OF TRANSMITTA
VILSONVILLE	March 17, 1986 JOB NO
O. Box 220 / Wilsonville, Oregon 97070 503 / 682-1011	CHARLES BREUER
0: <u>Charles Breuer</u>	E L.I.D. #7
P.O. Box 42535	
Portland, OR 97242	
· · · · ·	
O WHOH IT MAY CONCERN:	
WE ARE SENDING YOU X Attached Under	separate cover via the following if
Shop drawings Prints	Plans Samples Specifications
Copy of letter Change order	
COPIES DATE NO	DESCRIPTION
1 PIPELINE EASEMENT	an
	۵٬۹۳۳ - ۲۰۰۰
	,
THESE ARE TRANSMITTED as checked below:	
HESE ARE TRANSMITTED as checked below:	tted Resubmitcopies for approval
For approval Approved as submi	Submit copies for distribution
For approval Approved as submit For your use Approved as noted As requested Returned for corr	Submitcopies for distribution ections Returncorrected prints
For approval Approved as submit For your use Approved as noted As requested Returned for corr For review and comment X For Signatu	Submitcopies for distribution ections Returncorrected prints
For approval Approved as submit For your use Approved as noted As requested Returned for corr For review and comment X For Bids Due 19	Submitcopies for distribution rections Returncorrected prints re Prints returned after loan to WS
For approval Approved as submit For your use Approved as noted As requested Returned for corr For review and comment X For Bids Due 19 MARKS: Dear Mr. Breuer: The City of Will	Submit copies for distribution ections Return corrected prints re Prints returned after loan to us Isonville is in the process of completing
For approval Approved as submit For your use Approved as noted As requested Returned for corr For review and comment X For Signatu For Bids Due 19 MARKS: Dear Mr. Breuer: The City of Willing inal plans for L.I.D. #7, Boberg Road Reco	Submit copies for distribution rections Return corrected prints re Prints returned after loan to us Isonville is in the process of completing onstruction and Utility Improvements.
For approval Approved as submit For your use Approved as noted As requested Returned for corr For review and comment X For Signatu For Bids Due 19 MARKS: Dear Mr. Breuer: The City of Wi inal plans for L.I.D. #7, Boberg Road Reco onstruction is scheduled for May, 1986.	Submit copies for distribution ections Return corrected prints re Prints returned after loan to us Isonville is in the process of completing onstruction and Utility Improvements. In order to proceed with construction in a
For approval Approved as submit For your use Approved as noted As requested Returned for corr For review and comment X For Signatu For Bids Due 19 MARKS: Dear Mr. Breuer: The City of Willing inal plans for L.I.D. #7, Boberg Road Reco onstruction is scheduled for May, 1986. imely manner, the attached document must	Submitcopies for distribution rections Returncorrected prints re Prints returned after loan to us Isonville is in the process of completing onstruction and Utility Improvements. In order to proceed with construction in a be reviewed, signed by person listed, and
For approval Approved as submit For your use Approved as noted As requested Returned for corr For review and comment X For Signatu For Bids Due 19 MARKS: Dear Mr. Breuer: The City of Wi inal plans for L.I.D. #7, Boberg Road Reco onstruction is scheduled for May, 1986.	Submitcopies for distribution rections Returncorrected prints re Prints returned after loan to us Isonville is in the process of completing onstruction and Utility Improvements. In order to proceed with construction in a be reviewed, signed by person listed, and
For approval Approved as submit For your use Approved as noted As requested Returned for corr For review and comment X For Signatu For Bids Due 19 MARKS: Dear Mr. Breuer: The City of Willing inal plans for L.I.D. #7, Boberg Road Reco onstruction is scheduled for May, 1986. imely manner, the attached document must	Submitcopies for distribution rections Returncorrected prints re Prints returned after loan to us Isonville is in the process of completing onstruction and Utility Improvements. In order to proceed with construction in a be reviewed, signed by person listed, and

.

607

č,

Į.

ĺ

PIPELINE EASEMENT

KNOW ALL MEN BY THESE PRESENTS, that Charles F. Breuer (Buyer) and Theodore R. Godfrey (Seller) for the consideration of ______ dollar(s) to

paid, the receipt whereof is hereby acknowledged, do forever grant unto the CITY OF WILSONVILLE, a municipal corporation a permanent rightof-way and easement over and along the full length of the premises described as follows, to wit:

NONE

ł

together with a temporary (construction) easement as follows, to wit:

SEE EXHIBIT "B" (2 Pages) attached hereto, and incorporated by reference as if fully set forth herein.

The temporary (construction) easement shall be effective only for and during the time of the initial construction and laying of the pipeline hereinafter described.

TO HAVE AND TO HOLD the above described permanent right-of-way unto said grantee in accordance with the conditions and covenants as follows:

The permanent right-of-way and easement shall include the right, privilege, and authority, to the said City of Wilsonville, to excavate for, and to construct, build, install, lay, patrol, operate, maintain, repair, replace and remove an underground sanitary sewer, storm drain, or water pipeline or pipelines, with all appurtenances incident thereof or necessary therewith, including aboveground valve boxes, fire hydrants or manholes, for the purpose of carrying or conveying potable water or catching, carrying and conveying sewage waste and surplus waters, and for similar uses in, under, and across the said premises, and to cut and remove from said right-of-way any trees and other obstructions which may endanger the safety or interfere with the use of said pipelines, or appurtenances attached to or connected therewith; and the right of ingress and egress to and over said described premises at any and all times for doing anything necessary, useful, or convenient for the enjoyment of the easement hereby granted. No building shall be constructed over the pipeline easement right-of-way.

Grantee will indemnify and hold harmless the Grantors, their heirs and assigns from claims for injury to person or property as a result of the negligence of the Grantee, its agents or employees in the construction, operation, or maintenance of said pipeline.

Pipeline Easement - Page 1

ſ

The City of Wilsonville, upon the initial installation, and upon each and every occasion that the same be repaired, renewed, added to, or removed, shall restore the premises of the Grantor, and any improvements disturbed by the City, to as good condition as they were prior to any such installation or work, including the restoration of any topsoil and lawn.

Signature

Signature

STATE OF OREGON)) ss County of) On this _____ day of _____, 19____, before me, a notary public in and for said County and State, personally appeared the above named ______

and acknowledged the foregoing instrument to be their voluntary act and deed.

NOTARY PUBLIC OF OREGON

My Commission Expires:

STATE OF OREGON)) ss County of) On this _____ day of _____, 19____, before me, a notary public

in and for said County and State, personally appeared the above named

and acknowledged the foregoing instrument to be their voluntary act and deed.

NOTARY PUBLIC OF OREGON

My Commission Expires: _____



Approved as to form this _____ day of _____, 19____ Approved as to legal description this _____ day of _____, 19___.

City of Wilsonville, Oregon City Attorney City of Wilsonville, Oregon Public Works Director

Accepted on behalf of the City of Wilsonville, Oregon, this _____ day of ______, 19_____.

MAYOR

. 1

(

ATTESTED TO:

DEANNA J. THOM, CITY RECORDER

DATE

After recording, return to:

City Recorder City of Wilsonville P.O. Box 220 Wilsonville, OR 97070

Pipeline Easement - Page 3

EXHIBIT "B" Page 1 of 2

CONSTRUCTION EASEMENT Tax Lot 500 Map 3-1W-14B

Over a parcel of land in the east one-half (1/2) of the northwest one-quarter (1/4) of Section 14, Township 3 South, Range 1 West, Willamette Meridian, City of Wilsonville, Clackamas County, Oregon, described as being the southerly forty (40) feet (measured at right angles) of that tract of land described in Fee No. 79-15356 (contract) of the Clackamas County Records.

2/17/86 CRC 84.458.192

1

4

458DESC.F17(P1)

