RESOLUTION NO. 1256

A RESOLUTION AUTHORIZING THE CITY OF WILSONVILLE TO NEGOTIATE AND ACQUIRE LAND FOR THE CONSTRUCTION OF THE BOECKMAN CREEK DETENTION STRUCTURE

WHEREAS, under and by virtue of the laws of the State of Oregon and under its charter, the City of Wilsonville is duly authorized and empowered to construct, operate, maintain, reconstruct and repair the street, water, sanitary sewer, and storm drain systems public improvements within and without the City limits and to provide right-of-way and easements for such public utilities; and

WHEREAS, in order to carry out its public purpose in providing for the aforementioned public improvements for its street, water, sanitary sewer and storm drain systems as defined herein, the City may acquire such real property as may be deemed necessary and proper for such public purpose; and

WHEREAS, the City of Wilsonville is lawfully empowered to construct certain planned public improvements projects, and to acquire land necessary and proper for such public purposes and to do so in conjunction with the City of Wilsonville's Master Utility Plans and adopted capital improvement program; and

WHEREAS, the public improvements associated with Boeckman Creek Detention Structure is a duly authorized City Project; and

WHEREAS, in comparing the location and cost amounts for the aforementioned construction and the easements along with the existing and proposed uses of the subject properties the alternative presented herein reflects the least amount of easements, private injury, and construction costs needed to ensure a safe, efficient, and adequate public improvement; therefore, the project is planned and located in a manner which will be the most compatible with the greatest public good and the least private injury.

NOW, THEREFORE, THE CITY OF WILSONVILLE CITY COUNCIL RESOLVES AS FOLLOWS:

- 1. There is needed and required for the public purpose of providing public improvements for the residents of the City of Wilsonville acquisition of easements indicated on the attached Exhibits "A" through "G" and by this reference made a part hereof.
- 2. The real property is required for the aforementioned public improvements and the improvements have been planned and located in a manner most compatible with the greatest public good and the least private injury.

- 3. The City and its attorneys are authorized and directed to attempt to agree with the owners of the real property herein described as to the compensation to be paid for the appropriation of the property and in the event that an agreement cannot be reached, then to commence and prosecute to final determination such condemnation proceeding as may be deemed necessary to acquire the real property.
- 4. Upon trial of an action of condemnation, the attorneys for the City are authorized to make such stipulation, agreement or admission as in their judgment may be in the best interests of the city.

ADOPTED by the City Council of the City of Wilsonville at a regular meeting thereof this 4th day of March, 1996 and filed with the Wilsonville City Recorder this date.

GERALD A. KRUMMEL, Mayor

ATTEST:

Jandia CKing SANDRA C. KING, City Recorder

SUMMARY OF Votes:

Mayor Krummel

Yes

Councilor Lehan

Yes

Councilor Hawkins

Yes

Councilor Leahy

Yes

Councilor Leo

Yes

EXHIBIT A

WILX0011 L.I.D. No. 12-95-ST Canyon Creek Road North City of Wilsonville, Oregon GRA, DEA Inc. 1-18-96 Parcel(s) 1 Crawford, John William 7331 S.W. Boeckman Rd. Wilsonville, OR 97070 Clackamas County Document No. 93-89130 3S-1W-12-2700



PARCEL 1 - Storm Drainage Easement

A parcel of land lying in the Southwest one-quarter of Section 12, Township 3 South, Range 1 West, W.M., Clackamas County, Oregon and, being a portion of that property conveyed in the Deed to John William Crawford, recorded June 1, 1993 as Document No. 93-89130, Clackamas County Book of Records; the said parcel being all of that portion of said property, lying along Boeckman Creek, below the 150 foot elevation line described as follows:

Beginning at a point South 88° 52' 36" East a distance of 2,412.25 feet along the South line of said Section 12 and North 72.56 feet from the Southwest corner of said Section 12: thence North 42° 06' 08" East a distance of 32.52 feet; thence North 85° 05' 44" East a distance of 43.11 feet; thence North 17° 27' 50" West a distance of 35.93 feet; thence North 15° 23' 46" West a distance of 45.64 feet; thence North 52° 27' 47" East a distance of 32.24 feet; thence North 46° 43' 22" East a distance of 18.54 feet; thence North 70° 24' 57" West a distance of 36.88 feet; thence North 77° 54' 24" West a distance of 33.79 feet; thence North 22° 04' 51" West a distance of 34.98 feet; thence North 20° 57' 57" West a distance of 33.59 feet; thence North 02° 55' 11" East a distance of 30.89 feet; thence North 44° 42' 55" East a distance of 22.98 feet; thence North 65° 51' 23" East a distance of 38.26 feet; thence North 46° 35' 38" East a distance of 34.81 feet; thence North 57° 58' 05" West a distance of 14.02 feet; thence South 84° 11' 03" West a distance of 29.06 feet; thence North 87° 25' 17" West a distance of 38.82 feet; thence North 69° 37' 49" West a distance of 23.86 feet; Thence North 31° 52' 03" West a distance of 52.82 feet; thence North 06° 51' 08" East a distance of 36.26 feet; thence North 71° 25' 57" West a distance of 38.05 feet; thence North 25° 37' 50" West a distance of 36.25 feet; thence North 00° 24' 09" West a distance of 34.24 feet; thence North 06° 58' 38" West a distance of 55.89 feet; thence North 18° 46' 45" West a distance of 48.90 feet; thence North 27° 42' 08" West a distance of 54.22 feet; thence North 03° 07' 19" West a distance of 57.26 feet; thence North 05° 11' 59" East a distance of 58.35 feet; thence North 08° 07' 54" West a distance of 45.13 feet; thence North 09° 27' 34" East a distance of 32.25 feet; thence North 17° 43' 45" West a distance of 46. 49 feet; thence North 26° 13' 30" West a distance of 38.73 feet; thence North 04° 20' 04" West a distance of 41.77 feet; thence North

DEM

21° 44' 53" East a distance of 50.60 feet; thence North 43° 23' 20" East a distance of 53.40 feet; thence North 14° 10' 03" East a distance of 43.14 feet; thence North 20° 57' 36" East a distance of 48.02 feet; thence North 33° 56' 58" East a distance of 22.27 feet; thence North 23° 20' 59" East a distance of 15.32 feet; thence North 17° 42' 06" East a distance of 46.95 feet; thence North 03° 21' 29" West a distance of 100.12 feet; thence North 29° 51' 09" East a distance of 61.13 feet; thence North 10° 43' 17" East a distance of 21.63 feet; thence North 17° 59' 12" East a distance 37.97 feet; thence North 16° 18' 13" East a distance of 46.92 feet; thence North 14° 02' 29" East a distance of 38.41 feet; thence North 26° 39' 06" East a distance of 29.04 feet; thence North 44° 44' 07" East a distance of 60.62 feet; thence North 45° 22' 12" East a distance of 73.42 feet; thence North 20° 28' 51" East a distance of 88.42 feet; thence North 13° 45' 52" West a distance of 44.50 feet; thence North 32° 40' 49" East a distance of 18.67 feet; thence North 68° 05' 42" East a distance of 49.00 feet; thence South 86° 22' 45" East a distance of 40.18 feet; thence North 73°17' 11" East a distance of 45.29 feet; thence North 62° 22' 57" East a distance of 40.01 feet; thence North 21° 10' 58" East a distance of 40.62 feet; thence North 10° 10' 07" East a distance of 43.63 feet; thence North 38° 45' 07" East a distance of 41.59 feet; thence North 02° 31' 08" East a distance of 44.44 feet; thence North 34° 51' 28" East a distance of 23.38 feet; thence North 66° 34' 20" East a distance of 19.54 feet; thence South 82° 38' 13" East a distance of 31.23 feet; thence North 22° 18' 26" East a distance of 33.11 feet; thence North 15° 14' 45" East a distance of 43.53 feet; thence North 77° 05' 35" East a distance of 13.41 feet; thence South 68° 27' 00" East a distance of 17.31 feet; thence North 75° 12' 00" East a distance of 31.13 feet; thence North 68° 53' 37" West a distance of 10.35 feet; thence North 54° 24' 05" West a distance of 41.09 feet; thence North 67° 06' 43" East a distance of 17.24 feet; thence North 46° 42' 49" West a distance of 27.73 feet; thence North 44° 16' 23" East a distance of 17.94 feet; thence North 63° 20' 52" West a distance of 20.48 feet; thence North 22° 17' 14" West a distance of 23.65 feet; thence North 49° 35' 53" West a distance of 25.21 feet; thence South 88° 53' 59" West a distance of 18.94 feet; thence North 44° 24' 49" West a distance of 45.97 feet; thence South 26° 44' 18" East a distance of 28.31 feet; thence South 03° 28' 44" East a distance of 24.41 feet; thence South 19° 13' 08" East a distance of 19.86 feet; thence South 07° 30' 09" West a distance of 25.12 feet; thence South 25° 00' 06" West a distance of 28.05 feet; thence South 71° 52' 31" West a distance of 38.00 feet; thence South 71° 52' 52" West a distance of 26.16 feet; thence South 41° 05' 51" West a distance of 37,22 feet; thence South 07° 03' 03" West a distance of 49.00 feet; thence South 35° 06' 47" West a distance of 33.10 feet; thence South 40° 12' 08" West a distance of 47.44 feet; thence South 37° 43' 59" West a distance of 44.72 feet; thence South 75° 32' 08" West a distance of 35.03 feet; thence South 68° 23' 27" West a distance of 54.34 feet; thence South 75° 21' 04" West a distance of 65.47 feet; thence South 47° 00' 26" West a distance of 66.14 feet; thence South 15° 18' 23" West a distance of 85.78 feet; thence South 17° 25' 09" West a distance of 53.69 feet; thence South 32° 53' 27" West a

30° 22' 42" West a distance of 36.48 feet; thence South 78° 13' 43" West a distance of 27.76 feet; thence North 78° 56' 25" West a distance of 42.81 feet; thence South 80° 45' 56" West a distance of 88.41 feet; thence South 72° 50' 16" East a distance of 69.52 feet; thence South 67° 11' 33" East a distance of 35.03 feet; thence South 26° 19' 05" East a distance of 19.03 feet; thence South 03° 33' 38" West a distance of 47.97 feet; thence South 00° 26' 16" East a distance of 42.58 feet; thence South 10° 34' 01" West a distance of 53.24 feet; thence South 08° 27' 57" West a distance of 79.58 feet; thence South 35° 06' 01" West a distance of 47.28 feet; thence South 26° 16' 40" West a distance of 42.63 feet; thence South 49° 02' 28" West a distance of 43.47 feet; thence South 26° 50' 46" West a distance of 42.56 feet; thence South 08° 02' 41" West a distance of 58.36 feet; thence South 11° 21' 44" West a distance of 48.68 feet; thence South 06° 33' 42" East a distance of 43.30 feet; thence South 06° 49' 12" East a distance of 53.50 feet; thence South 12° 18' 12" East a distance of 49.36 feet; thence South 05° 03' 50" East a distance of 55.07 feet; thence South 01° 08' 08" West a distance of 43.10 feet; thence South 07° 22' 01" East a distance of 53.02 feet; thence South 01° 42' 03" West a distance of 57.53 feet; thence South 22° 38' 34" East a distance of 58.01 feet; South 10° 21' 06" West a distance of 19.30 feet; thence South 34° 13' 14" East a distance of 35.43 feet; thence South 09° 23' 33" East a distance of 45.54 feet; thence South 19° 35' 06" East a distance of 57.40 feet; thence South 21° 48' 59" East a distance of 39.31 feet; thence South 29° 09' 01" East a distance of 57.52 feet; thence South 13° 16' 52" East a distance of 30.92 feet; thence South 37° 14' 36" East a distance of 28.45 feet; thence South 20° 52' 01" East a distance of 42.60 feet; thence South 08° 20' 27" East a distance of 58.71 feet; thence South 00° 06' 45" West a distance of 45.68 feet; thence South 17° 06' 49" East a distance of 44.13 feet; thence South 12° 16' 41" East a distance of 49.59 feet; thence South 22° 37' 43" East a distance of 35.16 feet; thence South 74° 02' 20" East a distance of 15.52 feet; thence South 88° 55' 42" East a distance of 42.56 feet; thence North 85° 45' 49" East a distance of 37.07 feet to

distance of 94.52 feet; thence South 13° 47' 58" West a distance of 58.55 feet; thence South

Bearings are based on the Oregon Coordinate System, North Zone. Elevations are based on City of Wilsonville vertical datum.

The parcel of land to which this description applies contains 2.573 acres, or 112,080

REGISTERED

square feet, more or less.

the point of beginning.

GRA, DEA Inc.
2-26-96
GRA:dlh\0:\project\w\wilx0011\crawford.leg

DAVID EVANS AND ASSOCIATES, INC. A PROFESSIONAL SERVICES CONSULTING FIRM

PROFESSIONAL LAND SURVEYOR

OREGON

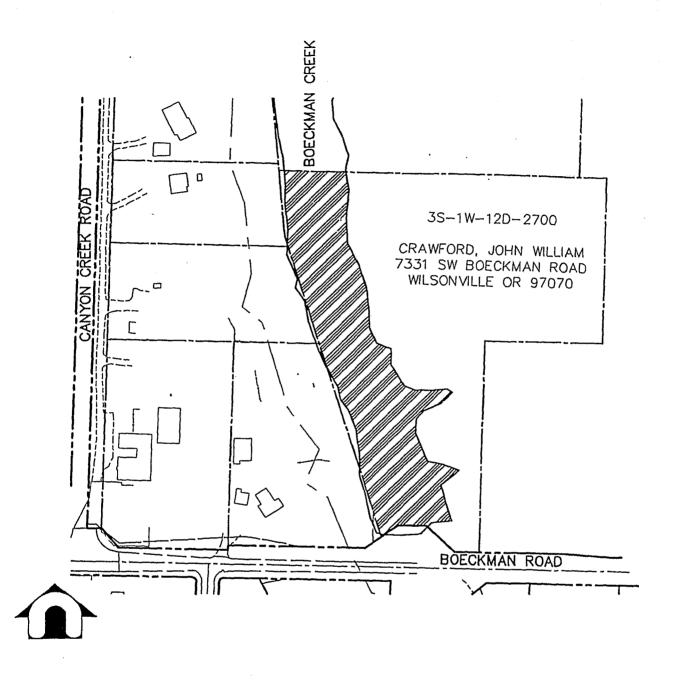
JULY 25, 1990

GARY R. ANDERSON

2434

Revenul 12/31/97

DEG





PERMANENT DRAINAGE **EASEMENT**

PROJECT



CANYON CREEK ROAD NORTH TITLE L.I.D. NO. 12-95-ST **CRAWFORD EXHIBIT** JOB NO. DRAWN DY DESTON BY SCALE DATE WILX COII TAS · GRA 1" . 200" 2-26-96 WILX0011 L.I.D. No. 12-95-ST Canyon Creek Road North City of Wilsonville, Oregon GRA, DEA Inc. 2-26-96 Parcel(s) 1 Belieu, Mary Alice 7480 S.W. Frog Pond LN Wilsonville, OR 97070 Clackamas County Document No. 95-30958 3S-1W-12-2800



PARCEL 1 - Storm Drainage Easement

A parcel of land lying in the Southwest one-quarter of Section 12, Township 3 South, Range 1 West, W.M., Clackamas County, Oregon and, being a portion of that property conveyed in the Deed to Mary Alice Belieu, recorded May 30, 1995 as Document No. 95-30958, Clackamas County Book of Records; the said parcel being all of that portion of said property, lying along Boeckman Creek, below the 150 foot elevation line described as follows:

Beginning at a point South 88° 52' 36" East a distance of 2,412,25 feet along the South line of said Section 12 and North 72.56 feet from the Southwest corner of said Section 12: thence North 42° 06' 08" East a distance of 32.52 feet; thence North 85° 05' 44" East a distance of 43.11 feet; thence North 17° 27' 50" West a distance of 35.93 feet; thence North 15° 23' 46" West a distance of 45.64 feet; thence North 52° 27' 47" East a distance of 32.24 feet; thence North 46° 43' 22" East a distance of 18.54 feet; thence North 70° 24' 57" West a distance of 36.88 feet; thence North 77° 54' 24" West a distance of 33.79 feet; thence North 22° 04' 51" West a distance of 34.98 feet; thence North 20° 57' 57" West a distance of 33.59 feet; thence North 02° 55' 11" East a distance of 30,89 feet; thence North 44° 42' 55" East a distance of 22.98 feet; thence North 65° 51' 23" East a distance of 38.26 feet; thence North 46° 35' 38" East a distance of 34.81 feet; thence North 57° 58' 05" West a distance of 14.02 feet; thence South 84° 11' 03" West a distance of 29.06 feet; thence North 87° 25' 17" West a distance of 38.82 feet; thence North 69° 37' 49" West a distance of 23.86 feet; Thence North 31° 52' 03" West a distance of 52.82 feet; thence North 06° 51' 08" East a distance of 36.26 feet: thence North 71° 25' 57" West a distance of 38.05 feet; thence North 25° 37' 50" West a distance of 36.25 feet; thence North 00° 24' 09" West a distance of 34.24 feet; thence North 06° 58' 38" West a distance of 55.89 feet; thence North 18° 46' 45" West a distance of 48.90 feet; thence North 27° 42' 08" West a distance of 54.22 feet; thence North 03° 07' 19" West a distance of 57.26 feet; thence North 05° 11' 59" East a distance of 58.35 feet; thence North 08° 07' 54" West a distance of 45.13 feet; thence North 09° 27' 34" East a distance of 32.25 feet; thence North 17° 43' 45" West a distance of 46. 49 feet; thence North 26° 13' 30" West a distance of 38.73 feet; thence North 04° 20' 04" West a distance of 41.77 feet; thence North

DEM

21° 44' 53" East a distance of 50.60 feet; thence North 43° 23' 20" East a distance of 53.40 feet; thence North 14° 10' 03" East a distance of 43.14 feet; thence North 20° 57' 36" East a distance of 48.02 feet; thence North 33° 56' 58" East a distance of 22.27 feet; thence North 23° 20' 59" East a distance of 15.32 feet; thence North 17° 42' 06" East a distance of 46.95 feet; thence North 03° 21' 29" West a distance of 100.12 feet; thence North 29° 51' 09" East a distance of 61.13 feet; thence North 10° 43' 17" East a distance of 21.63 feet; thence North 17° 59' 12" East a distance 37.97 feet; thence North 16° 18' 13" East a distance of 46.92 feet: thence North 14° 02' 29" East a distance of 38.41 feet; thence North 26° 39' 06" East a distance of 29.04 feet; thence North 44° 44' 07" East a distance of 60.62 feet; thence North 45° 22' 12" East a distance of 73.42 feet; thence North 20° 28' 51" East a distance of 88.42 feet; thence North 13° 45' 52" West a distance of 44.50 feet; thence North 32° 40' 49" East a distance of 18.67 feet; thence North 68° 05' 42" East a distance of 49.00 feet; thence South 86° 22' 45" East a distance of 40.18 feet; thence North 73°17' 11" East a distance of 45.29 feet; thence North 62° 22' 57" East a distance of 40.01 feet; thence North 21° 10' 58" East a distance of 40.62 feet; thence North 10° 10' 07" East a distance of 43.63 feet; thence North 38° 45' 07" East a distance of 41.59 feet; thence North 02° 31' 08" East a distance of 44.44 feet; thence North 34° 51' 28" East a distance of 23.38 feet; thence North 66° 34' 20" East a distance of 19.54 feet; thence South 82° 38' 13" East a distance of 31.23 feet; thence North 22° 18' 26" East a distance of 33.11 feet; thence North 15° 14' 45" East a distance of 43.53 feet; thence North 77° 05' 35" East a distance of 13.41 feet; thence South 68° 27' 00" East a distance of 17.31 feet; thence North 75° 12' 00" East a distance of 31.13 feet; thence North 68° 53' 37" West a distance of 10.35 feet; thence North 54° 24' 05" West a distance of 41.09 feet; thence North 67° 06' 43" East a distance of 17.24 feet; thence North 46° 42' 49" West a distance of 27.73 feet; thence North 44° 16' 23" East a distance of 17.94 feet; thence North 63° 20' 52" West a distance of 20.48 feet; thence North 22° 17' 14" West a distance of 23.65 feet; thence North 49° 35' 53" West a distance of 25.21 feet; thence South 88° 53' 59" West a distance of 18.94 feet; thence North 44° 24' 49" West a distance of 45.97 feet; thence South 26° 44' 18" East a distance of 28.31 feet; thence South 03° 28' 44" East a distance of 24.41 feet; thence South 19° 13' 08" East a distance of 19.86 feet; thence South 07° 30' 09" West a distance of 25.12 feet; thence South 25° 00' 06" West a distance of 28.05 feet; thence South 71° 52' 31" West a distance of 38.00 feet; thence South 71° 52' 52" West a distance of 26.16 feet; thence South 41° 05' 51" West a distance of 37,22 feet; thence South 07° 03' 03" West a distance of 49.00 feet; thence South 35° 06' 47" West a distance of 33.10 feet; thence South 40° 12' 08" West a distance of 47.44 feet; thence South 37° 43' 59" West a distance of 44.72 feet; thence South 75° 32' 08" West a distance of 35.03 feet; thence South 68° 23' 27" West a distance of 54.34 feet; thence South 75° 21' 04" West a distance of 65.47 feet; thence South 47° 00' 26" West a distance of 66.14 feet; thence South 15° 18' 23" West a distance of 85.78 feet; thence South 17° 25' 09" West a distance of 53.69 feet; thence South 32° 53' 27" West a

distance of 94.52 feet; thence South 13° 47' 58" West a distance of 58,55 feet; thence South 30° 22' 42" West a distance of 36.48 feet; thence South 78° 13' 43" West a distance of 27.76 feet; thence North 78° 56' 25" West a distance of 42.81 feet; thence South 80° 45' 56" West a distance of 88.41 feet; thence South 72° 50' 16" East a distance of 69.52 feet; thence South 67° 11' 33" East a distance of 35.03 feet; thence South 26° 19' 05" East a distance of 19.03 feet: thence South 03° 33' 38" West a distance of 47.97 feet; thence South 00° 26' 16" East a distance of 42.58 feet; thence South 10° 34' 01" West a distance of 53.24 feet; thence South 08° 27' 57" West a distance of 79.58 feet; thence South 35° 06' 01" West a distance of 47.28 feet; thence South 26° 16' 40" West a distance of 42.63 feet; thence South 49° 02' 28" West a distance of 43.47 feet; thence South 26° 50' 46" West a distance of 42.56 feet; thence South 08° 02' 41" West a distance of 58.36 feet; thence South 11° 21' 44" West a distance of 48.68 feet; thence South 06° 33' 42" East a distance of 43.30 feet; thence South 06° 49' 12" East a distance of 53.50 feet; thence South 12° 18' 12" East a distance of 49,36 feet; thence South 05° 03' 50" East a distance of 55.07 feet; thence South 01° 08' 08" West a distance of 43.10 feet; thence South 07° 22' 01" East a distance of 53.02 feet; thence South 01° 42' 03" West a distance of 57.53 feet; thence South 22° 38' 34" East a distance of 58.01 feet; South 10° 21' 06" West a distance of 19.30 feet; thence South 34° 13' 14" East a distance of 35.43 feet; thence South 09° 23' 33" East a distance of 45.54 feet; thence South 19° 35' 06" East a distance of 57.40 feet; thence South 21° 48' 59" East a distance of 39.31 feet; thence South 29° 09' 01" East a distance of 57.52 feet; thence South 13° 16' 52" East a distance of 30.92 feet; thence South 37° 14' 36" East a distance of 28.45 feet; thence South 20° 52' 01" East a distance of 42.60 feet; thence South 08° 20' 27" East a distance of 58.71 feet; thence South 00° 06' 45" West a distance of 45.68 feet; thence South 17° 06' 49" East a distance of 44.13 feet; thence South 12° 16' 41" East a distance of 49.59 feet; thence South 22° 37' 43" East a distance of 35.16 feet; thence South 74° 02' 20" East a distance of 15.52 feet; thence South 88° 55' 42" East a distance of 42.56 feet; thence North 85° 45' 49" East a distance of 37.07 feet to the point of beginning.

Bearings are based on the Oregon Coordinate System, North Zone. Elevations are based on Cith of Wilsonville vertical datum.

The parcel of land to which this description applies contains 2.101 acres, or 91,505 square feet, more or less.

GRA, DEA Inc. 2-26-96

GRA:kyglo:\project\w\wilx0011\belieu.leg

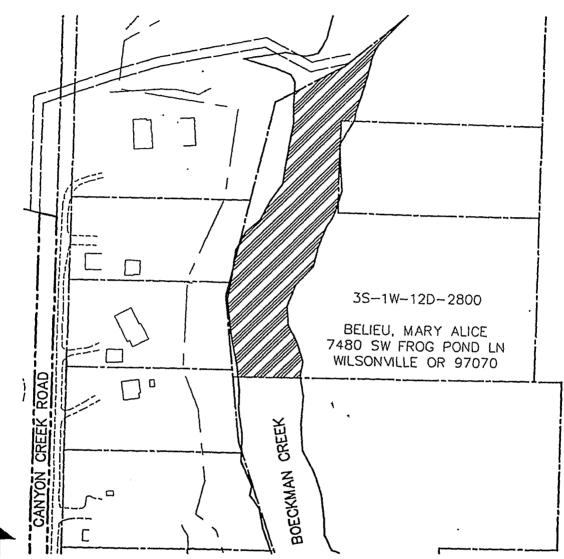
DAVID EVANS AND ASSOCIATES, INC. A PROFESSIONAL SERVICES CONSULTING FIRM

REGISTERED PROFESSIONAL LAND SURVEYOR

ORÉGON JULY 25, 1990 GARY R. ANDERSON

Renewal 12/31/97

5)@n







PERMANENT DRAINAGE EASEMENT



PROJECT	CANY	ON CREE	K ROAD NO	ORTH	
TITLE	L.I.D. NO. 12-95-ST				
		BELIEU	EXHIBIT		
JOB NO.	DRAWN BY TAS	desich by GRA	SCALE " + 200'	DATE 2-26-9	36

EXHIBIT C

WILX0011 L.I.D. No. 12-95-ST Canyon Creek Road North City of Wilsonville, Oregon GRA, DEA Inc. 2-26-96 Parcel(s) 1 George, Douglas E. 7500 S.W. Frog Pond LN Wilsonville, OR 97070 Clackamas County Document No. 90-16753 3S-1W-12-2801



PARCEL 1 - Storm Drainage Easement

A parcel of land lying in the Southwest one-quarter of Section 12, Township 3 South, Range 1 West, W.M., Clackamas County, Oregon and, being a portion of that property conveyed in the Deed to Douglas E. George, recorded April 1, 1990 as Document No. 90-16753, Clackamas County Book of Records; the said parcel being all of that portion of said property, lying along Boeckman Creek, below the 150 foot elevaton line described as follows:

Beginning at a point South 88° 52' 36" East a distance of 2,412.25 feet along the South line of said Section 12 and North 72.56 feet from the Southwest corner of said Section 12; thence North 42° 06' 08" East a distance of 32.52 feet; thence North 85° 05' 44" East a distance of 43.11 feet; thence North 17° 27' 50" West a distance of 35.93 feet; thence North 15° 23' 46" West a distance of 45.64 feet; thence North 52° 27' 47" East a distance of 32.24 feet; thence North 46° 43' 22" East a distance of 18.54 feet; thence North 70° 24' 57" West a distance of 36.88 feet; thence North 77° 54' 24" West a distance of 33.79 feet; thence North 22° 04' 51" West a distance of 34.98 feet; thence North 20° 57' 57" West a distance of 33.59 feet; thence North 02° 55' 11" East a distance of 30.89 feet; thence North 44° 42' 55" East a distance of 22.98 feet; thence North 65° 51' 23" East a distance of 38.26 feet; thence North 46° 35' 38" East a distance of 34.81 feet; thence North 57° 58' 05" West a distance of 14.02 feet; thence South 84° 11' 03" West a distance of 29.06 feet; thence North 87° 25' 17" West a distance of 38.82 feet; thence North 69° 37' 49" West a distance of 23.86 feet; Thence North 31° 52' 03" West a distance of 52.82 feet; thence North 06° 51' 08" East a distance of 36.26 feet; thence North 71° 25' 57" West a distance of 38.05 feet; thence North 25° 37' 50" West a distance of 36.25 feet; thence North 00° 24' 09" West a distance of 34.24 feet; thence North 06° 58' 38" West a distance of 55.89 feet; thence North 18° 46' 45" West a distance of 48.90 feet; thence North 27° 42' 08" West a distance of 54.22 feet; thence North 03° 07' 19" West a distance of 57.26 feet; thence North 05° 11' 59" East a distance of 58.35 feet; thence North 08° 07' 54" West a distance of 45.13 feet; thence North 09° 27' 34" East a distance of 32.25 feet; thence North 17° 43' 45" West a distance of 46. 49 feet; thence North 26° 13' 30" West a distance of 38.73 feet; thence North 04° 20' 04" West a distance of 41.77 feet; thence North

DEM

21° 44' 53" East a distance of 50.60 feet; thence North 43° 23' 20" East a distance of 53.40 feet; thence North 14° 10' 03" East a distance of 43.14 feet; thence North 20° 57' 36" East a distance of 48.02 feet; thence North 33° 56' 58" East a distance of 22.27 feet; thence North 23° 20' 59" East a distance of 15.32 feet; thence North 17° 42' 06" East a distance of 46.95 feet; thence North 03° 21' 29" West a distance of 100.12 feet; thence North 29° 51' 09" East a distance of 61.13 feet; thence North 10° 43' 17" East a distance of 21.63 feet; thence North 17° 59' 12" East a distance 37.97 feet; thence North 16° 18' 13" East a distance of 46.92 feet: thence North 14° 02' 29" East a distance of 38.41 feet; thence North 26° 39' 06" East a distance of 29.04 feet; thence North 44° 44' 07" East a distance of 60.62 feet; thence North 45° 22' 12" East a distance of 73.42 feet; thence North 20° 28' 51" East a distance of 88.42 feet; thence North 13° 45' 52" West a distance of 44.50 feet; thence North 32° 40' 49" East a distance of 18.67 feet; thence North 68° 05' 42" East a distance of 49.00 feet; thence South 86° 22' 45" East a distance of 40.18 feet; thence North 73°17' 11" East a distance of 45.29 feet; thence North 62° 22' 57" East a distance of 40.01 feet; thence North 21° 10' 58" East a distance of 40.62 feet; thence North 10° 10' 07" East a distance of 43.63 feet; thence North 38° 45' 07" East a distance of 41.59 feet; thence North 02° 31' 08" East a distance of 44.44 feet; thence North 34° 51' 28" East a distance of 23.38 feet; thence North 66° 34' 20" East a distance of 19.54 feet; thence South 82° 38' 13" East a distance of 31.23 feet; thence North 22° 18' 26" East a distance of 33.11 feet; thence North 15° 14' 45" East a distance of 43.53 feet; thence North 77° 05' 35" East a distance of 13.41 feet; thence South 68° 27' 00" East a distance of 17.31 feet; thence North 75° 12' 00" East a distance of 31.13 feet; thence North 68° 53' 37" West a distance of 10.35 feet; thence North 54° 24' 05" West a distance of 41.09 feet; thence North 67° 06' 43" East a distance of 17.24 feet; thence North 46° 42' 49" West a distance of 27.73 feet; thence North 44° 16' 23" East a distance of 17.94 feet; thence North 63° 20' 52" West a distance of 20.48 feet; thence North 22° 17' 14" West a distance of 23.65 feet; thence North 49° 35' 53" West a distance of 25.21 feet; thence South 88° 53' 59" West a distance of 18.94 feet; thence North 44° 24' 49" West a distance of 45.97 feet; thence South 26° 44' 18" East a distance of 28.31 feet; thence South 03° 28' 44" East a distance of 24.41 feet; thence South 19° 13' 08" East a distance of 19.86 feet; thence South 07° 30' 09" West a distance of 25.12 feet; thence South 25° 00' 06" West a distance of 28.05 feet; thence South 71° 52' 31" West a distance of 38.00 feet; thence South 71° 52' 52" West a distance of 26.16 feet; thence South 41° 05' 51" West a distance of 37.22 feet; thence South 07° 03' 03" West a distance of 49.00 feet; thence South 35° 06' 47" West a distance of 33.10 feet; thence South 40° 12' 08" West a distance of 47.44 feet; thence South 37° 43' 59" West a distance of 44.72 feet; thence South 75° 32' 08" West a distance of 35.03 feet; thence South 68° 23' 27" West a distance of 54.34 feet; thence South 75° 21' 04" West a distance of 65.47 feet; thence South 47° 00' 26" West a distance of 66.14 feet; thence South 15° 18' 23" West a distance of 85.78 feet; thence South 17° 25' 09" West a distance of 53.69 feet; thence South 32° 53' 27" West a

distance of 94.52 feet; thence South 13° 47' 58" West a distance of 58.55 feet; thence South 30° 22' 42" West a distance of 36.48 feet; thence South 78° 13' 43" West a distance of 27.76 feet; thence North 78° 56' 25" West a distance of 42.81 feet; thence South 80° 45' 56" West a distance of 88.41 feet; thence South 72° 50' 16" East a distance of 69.52 feet; thence South 67° 11' 33" East a distance of 35.03 feet; thence South 26° 19' 05" East a distance of 19.03 feet; thence South 03° 33' 38" West a distance of 47.97 feet; thence South 00° 26' 16" East a distance of 42.58 feet; thence South 10° 34' 01" West a distance of 53.24 feet; thence South 08° 27' 57" West a distance of 79.58 feet; thence South 35° 06' 01" West a distance of 47.28 feet; thence South 26° 16' 40" West a distance of 42.63 feet; thence South 49° 02' 28" West a distance of 43.47 feet; thence South 26° 50' 46" West a distance of 42.56 feet; thence South 08° 02' 41" West a distance of 58.36 feet; thence South 11° 21' 44" West a distance of 48.68 feet; thence South 06° 33' 42" East a distance of 43.30 feet; thence South 06° 49' 12" East a distance of 53.50 feet; thence South 12° 18' 12" East a distance of 49.36 feet; thence South 05° 03' 50" East a distance of 55.07 feet; thence South 01° 08' 08" West a distance of 43.10 feet; thence South 07° 22' 01" East a distance of 53.02 feet; thence South 01° 42' 03" West a distance of 57.53 feet; thence South 22° 38' 34" East a distance of 58.01 feet; South 10° 21' 06" West a distance of 19.30 feet; thence South 34° 13' 14" East a distance of 35.43 feet; thence South 09° 23' 33" East a distance of 45.54 feet; thence South 19° 35' 06" East a distance of 57.40 feet; thence South 21° 48' 59" East a distance of 39.31 feet; thence South 29° 09' 01" East a distance of 57.52 feet; thence South 13° 16' 52" East a distance of 30.92 feet; thence South 37° 14' 36" East a distance of 28.45 feet; thence South 20° 52' 01" East a distance of 42.60 feet; thence South 08° 20' 27" East a distance of 58.71 feet; thence South 00° 06' 45" West a distance of 45.68 feet; thence South 17° 06' 49" East a distance of 44.13 feet; thence South 12° 16' 41" East a distance of 49,59 feet; thence South 22° 37' 43" East a distance of 35.16 feet; thence South 74° 02' 20" East a distance of 15.52 feet; thence South 88° 55' 42" East a distance of 42.56 feet; thence North 85° 45' 49" East a distance of 37.07 feet to the point of beginning.

Bearings are based on the Oregon Coordinate System, North Zone. Elevations are based on City of Wilsonville vertical datum.

The parcel of land to which this description applies contains 0.026 acres, or 1,110 square feet, more or less.

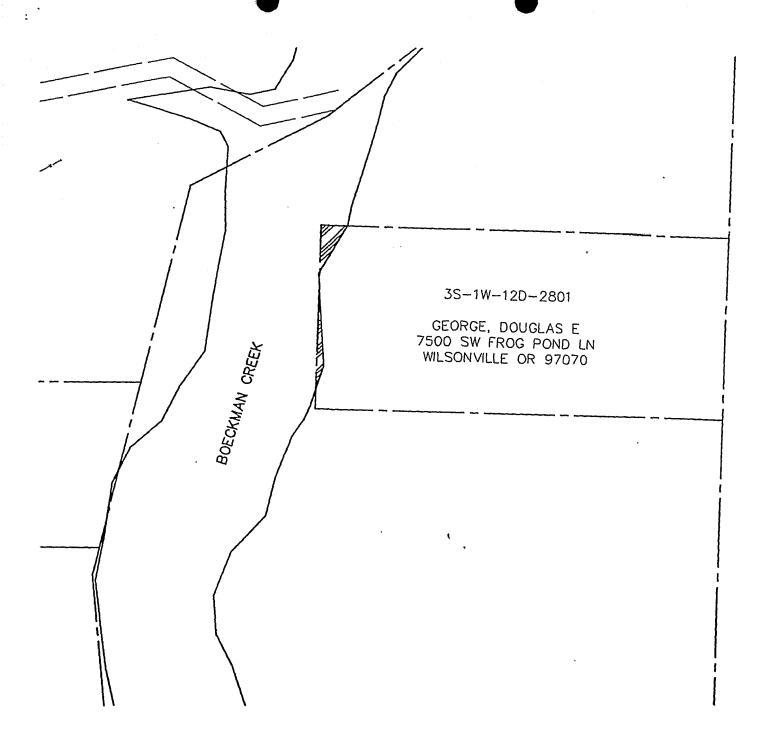
GRA, DEA Inc.
2-26-96
GRA:dihlo:\project\w\wilx0011\george.leg

DAVID EVANS AND ASSOCIATES, INC. A PROFESSIONAL SERVICES CONSULTING FIRM

REGISTERED PROFESSIONAL LAND SURVEYOR

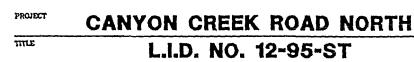
OREGON
JULY 25, 1990
GARY R. ANDERSON

Reneval 12/31/97





PERMANENT DRAINAGE EASEMENT



DAVID EVANS AND ASSOCIATES, INC. ESCHEER, SHYCTES, PARRIES, LARGOLFE ACRETICES BOOK EV, CORRETT FORMS FORTLAND, ME FEDIT (SEE)223-4053

JOB HO, DRAWN BY DESIGN BY SCALE DATE
UNLX COIL TAS 1 GRA I" 100' 2-26-96



WILX0011 L.I.D. No. 12-95-ST Canyon Creek Road North City of Wilsonville, Oregon GRA, DEA Inc. 2-26-96 Parcel(s) 1 Madrid, Herman A. & Inez C. 27490 SW Canyon Creek Rd. Wilsonville, OR 97070 Clackamas County Document No. 74-16369 3S-1W-12D-2900

PARCEL 1 - Storm Drainage Easement



A parcel of land lying in the Southwest one-quarter of Section 12, Township 3 South, Range 1 West, W.M., Clackamas County, Oregon and, being a portion of that property conveyed in the Deed to Herman A. Madrid and Inez C. Madrid, recorded June 14, 1974 as Document No. 74-16369, Clackamas County Book of Records; the said parcel being all of that portion of said property, lying along Boeckman Creek, below the 150 foot elevation line described as follows:

Beginning at a point South 88° 52' 36" East a distance of 2,412.25 feet along the South line of said Section 12 and North 72.56 feet from the Southwest corner of said Section 12; thence North 42° 06' 08" East a distance of 32.52 feet; thence North 85° 05' 44" East a distance of 43.11 feet; thence North 17° 27' 50" West a distance of 35.93 feet; thence North 15° 23' 46" West a distance of 45.64 feet; thence North 52° 27' 47" East a distance of 32.24 feet; thence North 46° 43' 22" East a distance of 18.54 feet; thence North 70° 24' 57" West a distance of 36.88 feet; thence North 77° 54' 24" West a distance of 33.79 feet; thence North 22° 04' 51" West a distance of 34.98 feet; thence North 20° 57' 57" West a distance of 33.59 feet; thence North 02° 55' 11" East a distance of 30.89 feet; thence North 44° 42' 55" East a distance of 22.98 feet; thence North 65° 51' 23" East a distance of 38.26 feet; thence North 46° 35' 38" East a distance of 34.81 feet; thence North 57° 58' 05" West a distance of 14.02 feet; thence South 84° 11' 03" West a distance of 29.06 feet; thence North 87° 25' 17" West a distance of 38.82 feet; thence North 69° 37' 49" West a distance of 23.86 feet; Thence North 31° 52' 03" West a distance of 52.82 feet; thence North 06° 51' 08" East a distance of 36.26 feet; thence North 71° 25' 57" West a distance of 38.05 feet; thence North 25° 37' 50" West a distance of 36.25 feet; thence North 00° 24' 09" West a distance of 34.24 feet; thence North 06° 58' 38" West a distance of 55.89 feet; thence North 18° 46' 45" West a distance of 48.90 feet; thence North 27° 42' 08" West a distance of 54.22 feet; thence North 03° 07' 19" West a distance of 57.26 feet; thence North 05° 11' 59" East a distance of 58.35 feet; thence North 05° 07' 54" West a distance of 45.13 feet; thence North 09° 27' 34" East a distance of 32.25 feet; thence North 17° 43' 45" West a distance of 46. 49 feet; thence North 26° 13' 30" West a distance of 38.73 feet; thence North 04° 20' 04" West a distance of 41.77 feet; thence North 21° 44' 53"

East a distance of 50.60 feet; thence North 43° 23' 20" East a distance of 53.40 feet; thence North 14° 10' 03" East a distance of 43.14 feet; thence North 20° 57' 36" East a distance of 48.02 feet; thence North 33° 56' 58" East a distance of 22.27 feet; thence North 23° 20' 59" East a distance of 15.32 feet; thence North 17° 42' 06" East a distance of 46.95 feet; thence North 03° 21' 29" West a distance of 100.12 feet; thence North 29° 51' 09" East a distance of 61.13 feet; thence North 10° 43' 17" East a distance of 21.63 feet; thence North 17° 59' 12" East a distance 37.97 feet; thence North 16° 18' 13" East a distance of 46.92 feet; thence North 14° 02' 29" East a distance of 38.41 feet; thence North 26° 39' 06" East a distance of 29.04 feet; thence North 44° 44' 07" East a distance of 60.62 feet; thence North 45° 22' 12" East a distance of 73.42 feet; thence North 20° 28' 51" East a distance of 88.42 feet; thence North 13° 45' 52" West a distance of 44.50 feet; thence North 32° 40' 49" East a distance of 18.67 feet; thence North 68° 05' 42" East a distance of 49.00 feet; thence South 86° 22' 45" East a distance of 40.18 feet; thence North 73°17' 11" East a distance of 45.29 feet; thence North 62° 22' 57" East a distance of 40.01 feet; thence North 21° 10' 58" East a distance of 40.62 feet; thence North 10° 10' 07" East a distance of 43.63 feet; thence North 38° 45' 07" East a distance of 41.59 feet; thence North 02° 31' 08" East a distance of 44.44 feet; thence North 34° 51' 28" East a distance of 23.38 feet; thence North 66° 34' 20" East a distance of 19.54 feet; thence South 82° 38' 13" East a distance of 31.23 feet; thence North 22° 18' 26" East a distance of 33.11 feet; thence North 15° 14' 45" East a distance of 43.53 feet; thence North 77° 05' 35" East a distance of 13.41 feet; thence South 68° 27' 00" East a distance of 17.31 feet; thence North 75° 12' 00" East a distance of 31.13 feet; thence North 68° 53' 37" West a distance of 10.35 feet; thence North 54° 24' 05" West a distance of 41.09 feet; thence North 67° 06' 43" East a distance of 17.24 feet; thence North 46° 42' 49" West a distance of 27.73 feet; thence North 44° 16' 23" East a distance of 17.94 feet; thence North 63° 20' 52" West a distance of 20.48 feet; thence North 22° 17' 14" West a distance of 23.65 feet; thence North 49° 35' 53" West a distance of 25.21 feet; thence South 88° 53' 59" West a distance of 18.94 feet; thence North 44° 24' 49" West a distance of 45.97 feet; thence South 26° 44' 18" East a distance of 28.31 feet; thence South 03° 28' 44" East a distance of 24.41 feet; thence South 19° 13' 08" East a distance of 19.86 feet; thence South 07° 30' 09" West a distance of 25.12 feet; thence South 25° 00' 06" West a distance of 28.05 feet; thence South 71° 52' 31" West a distance of 38.00 feet; thence South 71° 52' 52" West a distance of 26.16 feet; thence South 41° 05' 51" West a distance of 37.22 feet; thence South 07° 03' 03" West a distance of 49.00 feet; thence South 35° 06' 47" West a distance of 33.10 feet; thence South 40° 12' 08" West a distance of 47.44 feet; thence South 37° 43' 59" West a distance of 44.72 feet; thence South 75° 32' 08" West a distance of 35.03 feet; thence South 68° 23' 27" West a distance of 54.34 feet; thence South 75° 21' 04" West a distance of 65.47 feet; thence South 47° 00' 26" West a distance of 66.14 feet; thence South 15° 18' 23" West a distance of 85.78 feet; thence South 17° 25' 09" West a distance of 53.69 feet; thence South 32° 53' 27" West a distance of 94.52 feet; thence South 13° 47' 58" West a distance of 58.55 feet; thence South 30° 22' 42" West a distance of

36.48 feet; thence South 78° 13' 43" West a distance of 27.76 feet; thence North 78° 56' 25" West a distance of 42.81 feet; thence South 80° 45' 56" West a distance of 88.41 feet; thence South 72° 50' 16" East a distance of 69.52 feet; thence South 67° 11' 33" East a distance of 35.03 feet; thence South 26° 19' 05" East a distance of 19.03 feet; thence South 03° 33' 38" West a distance of 47.97 feet; thence South 00° 26' 16" East a distance of 42.58 feet; thence South 10° 34' 01" West a distance of 53.24 feet; thence South 08° 27' 57" West a distance of 79.58 feet; thence South 35° 06' 01" West a distance of 47.28 feet; thence South 26° 16' 40" West a distance of 42.63 feet; thence South 49° 02' 28" West a distance of 43.47 feet; thence South 26° 50' 46" West a distance of 42.56 feet; thence South 08° 02' 41" West a distance of 58.36 feet; thence South 11° 21' 44" West a distance of 48.68 feet; thence South 06° 33' 42" East a distance of 43.30 feet; thence South 06° 49' 12" East a distance of 53.50 feet; thence South 12° 18' 12" East a distance of 49.36 feet; thence South 05° 03' 50" East a distance of 55.07 feet; thence South 01° 08' 08" West a distance of 43.10 feet; thence South 07° 22' 01" East a distance of 53.02 feet; thence South 01° 42' 03" West a distance of 57.53 feet; thence South 22° 38' 34" East a distance of 58.01 feet; South 10° 21' 06" West a distance of 19.30 feet; thence South 34° 13' 14" East a distance of 35.43 feet; thence South 09° 23' 33" East a distance of 45.54 feet; thence South 19° 35' 06" East a distance of 57.40 feet; thence South 21° 48' 59" East a distance of 39.31 feet; thence South 29° 09' 01" East a distance of 57.52 feet; thence South 13° 16' 52" East a distance of 30.92 feet; thence South 37° 14' 36" East a distance of 28.45 feet; thence South 20° 52' 01" East a distance of 42.60 feet; thence South 08° 20' 27" East a distance of 58.71 feet; thence South 00° 06' 45" West a distance of 45.68 feet; thence South 17° 06' 49" East a distance of 44.13 feet; thence South 12° 16' 41" East a distance of 49.59 feet; thence South 22° 37' 43" East a distance of 35.16 feet; thence South 74° 02' 20" East a distance of 15.52 feet; thence South 88° 55' 42" East a distance of 42.56 feet; thence North 85° 45' 49" East a distance of 37.07 feet to the point of beginning.

Bearings are based on the Oregon Coordinate System, North Zone. Elevations are based on City of Wilsonville vertical datum.

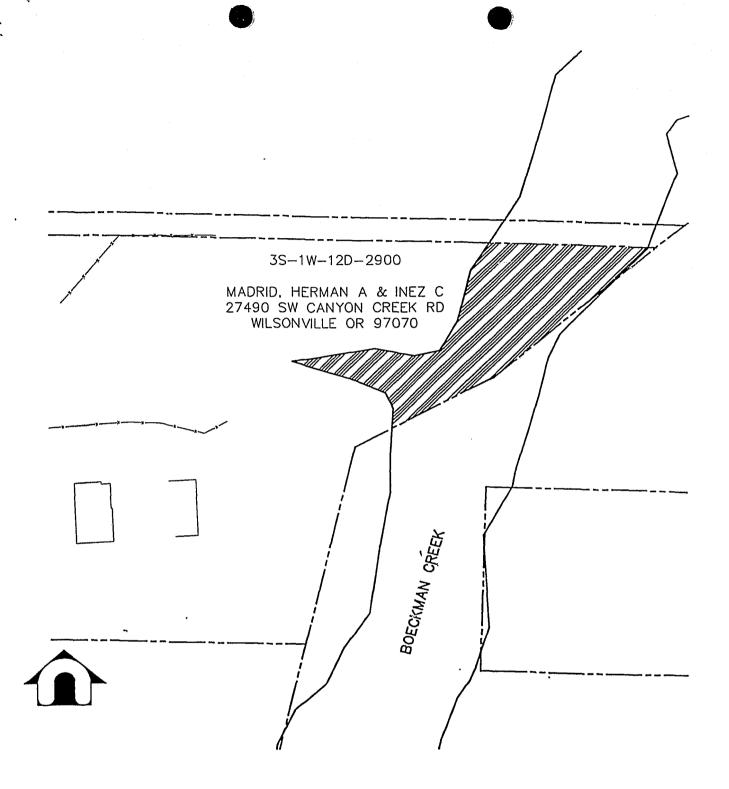
The parcel of land to which this description applies contains 0.572 acres, or 24,930 square feet, more or less.

GRA, DEA Inc. 2-26-96 GRA:kyglo:\project\w\wilx0011\madrid2.leg REGISTERED PROFESSIONAL LAND SURVEYOR

OREGON JULY 25, 1990 GARY R. ANDERSON 2434

DAVID EVANS AND ASSOCIATES, INC. A PROFESSIONAL SERVICES CONSULTING FIRM

Reven 12/31/97





PERMANENT DRAINAGE FACILITIES EASEMENT



PROJECT	* CANYON CREEK ROAD NORTH					
πιε L.I.D. NO. 12-95-ST						
		MADRID	EXHIBIT			
JOB NO.	DRAWN BY TAS	DESIGN BY GRA	1. = 100, 2015	DATE 2-26-96		

WILX0011 L.I.D. No. 12-95-ST Canyon Creek Road North City of Wilsonville, Oregon GRA, DEA Inc. 2-26-96 Parcel(s) 1 Tektronix, Inc.
P.O. Box 1000
Wilsonville, OR 97070
Clackamas County
Document No. 76-19494
3S-1W-12D-604

DEM

PARCEL 1 - Storm Drainage Easement

A parcel of land lying in the Southwest one-quarter of Section 12, Township 3 South, Range 1 West, W.M., Clackamas County, Oregon and, being a portion of that property conveyed in the Deed to Tektronix, Inc., recorded May 11, 1976 as Document No. 76-19494, Clackamas County Book of Records; the said parcel being all of that portion of said porperty, lying along Boeckman Creek, below the 150 foot elevation line described as follows:

Beginning at a point South 88° 52' 36" East a distance of 2,412,25 feet along the South line of said Section 12 and North 72.56 feet from the Southwest corner of said Section 12; thence North 42° 06' 08" East a distance of 32.52 feet; thence North 85° 05' 44" East a distance of 43.11 feet; thence North 17° 27' 50" West a distance of 35.93 feet; thence North 15° 23' 46" West a distance of 45.64 feet; thence North 52° 27' 47" East a distance of 32.24 feet; thence North 46° 43' 22" East a distance of 18.54 feet; thence North 70° 24' 57" West a distance of 36.88 feet; thence North 77° 54' 24" West a distance of 33.79 feet; thence North 22° 04' 51" West a distance of 34.98 feet; thence North 20° 57' 57" West a distance of 33.59 feet; thence North 02° 55' 11" East a distance of 30.89 feet; thence North 44° 42' 55" East a distance of 22.98 feet; thence North 65° 51' 23" East a distance of 38.26 feet; thence North 46° 35' 38" East a distance of 34.81 feet; thence North 57° 58' 05" West a distance of 14.02 feet; thence South 84° 11' 03" West a distance of 29.06 feet; thence North 87° 25' 17" West a distance of 38.82 feet; thence North 69° 37' 49" West a distance of 23.86 feet; Thence North 31° 52' 03" West a distance of 52.82 feet; thence North 06° 51' 08" East a distance of 36.26 feet; thence North 71° 25' 57" West a distance of 38.05 feet; thence North 25° 37' 50" West a distance of 36.25 feet; thence North 00° 24' 09" West a distance of 34.24 feet; thence North 06° 58' 38" West a distance of 55.89 feet; thence North 18° 46' 45" West a distance of 48.90 feet: thence North 27° 42' 08" West a distance of 54.22 feet; thence North 03° 07' 19" West a distance of 57.26 feet; thence North 05° 11' 59" East a distance of 58.35 feet; thence North 08° 07' 54" West a distance of 45.13 feet; thence North 09° 27' 34" East a distance of 32.25 feet; thence North 17° 43' 45" West a distance of 46. 49 feet; thence North 26° 13' 30" West a

DEM

distance of 38.73 feet; thence North 04° 20' 04" West a distance of 41.77 feet; thence North 21° 44' 53" East a distance of 50.60 feet; thence North 43° 23' 20" East a distance of 53.40 feet; thence North 14° 10' 03" East a distance of 43.14 feet; thence North 20° 57' 36" East a distance of 48.02 feet; thence North 33° 56' 58" East a distance of 22.27 feet; thence North 23° 20' 59" East a distance of 15.32 feet; thence North 17° 42' 06" East a distance of 46.95 feet; thence North 03° 21' 29" West a distance of 100.12 feet; thence North 29° 51' 09" East a distance of 61.13 feet; thence North 10° 43' 17" East a distance of 21.63 feet; thence North 17° 59' 12" East a distance 37.97 feet; thence North 16° 18' 13" East a distance of 46.92 feet; thence North 14° 02' 29" East a distance of 38.41 feet; thence North 26° 39' 06" East a distance of 29.04 feet; thence North 44° 44' 07" East a distance of 60.62 feet; thence North 45° 22' 12" East a distance of 73.42 feet; thence North 20° 28' 51" East a distance of 88.42 feet; thence North 13° 45' 52" West a distance of 44.50 feet; thence North 32° 40' 49" East a distance of 18.67 feet; thence North 68° 05' 42" East a distance of 49.00 feet; thence South 86° 22' 45" East a distance of 40.18 feet; thence North 73°17' 11" East a distance of 45.29 feet; thence North 62° 22' 57" East a distance of 40.01 feet; thence North 21° 10' 58" East a distance of 40.62 feet; thence North 10° 10' 07" East a distance of 43.63 feet; thence North 38° 45' 07" East a distance of 41.59 feet; thence North 02° 31' 08" East a distance of 44,44 feet; thence North 34° 51' 28" East a distance of 23.38 feet; thence North 66° 34' 20" East a distance of 19.54 feet; thence South 82° 38' 13" East a distance of 31.23 feet; thence North 22° 18' 26" East a distance of 33.11 feet; thence North 15° 14' 45" East a distance of 43.53 feet; thence North 77° 05' 35" East a distance of 13.41 feet; thence South 68° 27' 00" East a distance of 17.31 feet; thence North 75° 12' 00" East a distance of 31.13 feet; thence North 68° 53' 37" West a distance of 10.35 feet; thence North 54° 24' 05" West a distance of 41.09 feet; thence North 67° 06' 43" East a distance of 17.24 feet; thence North 46° 42' 49" West a distance of 27.73 feet; thence North 44° 16' 23" East a distance of 17.94 feet; thence North 63° 20' 52" West a distance of 20.48 feet; thence North 22° 17' 14" West a distance of 23.65 feet; thence North 49° 35' 53" West a distance of 25.21 feet; thence South 88° 53' 59" West a distance of 18.94 feet; thence North 44° 24' 49" West a distance of 45.97 feet; thence South 26° 44' 18" East a distance of 28.31 feet; thence South 03° 28' 44" East a distance of 24.41 feet; thence South 19° 13' 08" East a distance of 19.86 feet; thence South 07° 30' 09" West a distance of 25.12 feet; thence South 25° 00' 06" West a distance of 28.05 feet; thence South 71° 52' 31" West a distance of 38.00 feet; thence South 71° 52' 52" West a distance of 26.16 feet; thence South 41° 05' 51" West a distance of 37.22 feet; thence South 07° 03' 03" West a distance of 49.00 feet; thence South 35° 06' 47" West a distance of 33.10 feet; thence South 40° 12' 08" West a distance of 47.44 feet; thence South 37° 43' 59" West a distance of 44.72 feet; thence South 75° 32' 08" West a distance of 35.03 feet; thence South 68° 23' 27" West a distance of 54.34 feet; thence South 75° 21' 04" West a distance of 65.47 feet; thence South

47° 00' 26" West a distance of 66.14 feet; thence South 15° 18' 23" West a distance of 85.78 Pfeet: thence South 17° 25' 09" West a distance of 53.69 feet; thence South 32° 53' 27" West a distance of 94.52 feet; thence South 13° 47' 58" West a distance of 58.55 feet; thence South 30° 22' 42" West a distance of 36.48 feet; thence South 78° 13' 43" West a distance of 27.76 feet: thence North 78° 56' 25" West a distance of 42.81 feet; thence South 80° 45' 56" West a distance of 88.41 feet; thence South 72° 50' 16"-East a distance of 69.52 feet; thence South 67° 11' 33" East a distance of 35.03 feet; thence South 26° 19' 05" East a distance of 19.03 feet; thence South 03° 33' 38" West a distance of 47.97 feet; thence South 00° 26' 16" East a distance of 42.58 feet; thence South 10° 34' 01" West a distance of 53.24 feet; thence South 08° 27' 57" West a distance of 79.58 feet; thence South 35° 06' 01" West a distance of 47.28 feet; thence South 26° 16' 40" West a distance of 42.63 feet; thence South 49° 02' 28" West a distance of 43.47 feet; thence South 26° 50' 46" West a distance of 42.56 feet; thence South 08° 02' 41" West a distance of 58.36 feet; thence South 11° 21' 44" West a distance of 48.68 feet; thence South 06° 33' 42" East a distance of 43.30 feet; thence South 06° 49' 12" East a distance of 53.50 feet; thence South 12° 18' 12" East a distance of 49.36 feet; thence South 05° 03' 50" East a distance of 55.07 feet; thence South 01° 08' 08" West a distance of 43.10 feet; thence South 07° 22' 01" East a distance of 53.02 feet; thence South 01° 42' 03" West a distance of 57.53 feet; thence South 22° 38' 34" East a distance of 58.01 feet; South 10° 21' 06" West a distance of 19.30 feet; thence South 34° 13' 14" East a distance of 35.43 feet; thence South 09° 23' 33" East a distance of 45.54 feet; thence South 19° 35' 06" East a distance of 57.40 feet; thence South 21° 48' 59" East a distance of 39.31 feet; thence South 29° 09' 01" East a distance of 57.52 feet; thence South 13° 16' 52" East a distance of 30.92 feet; thence South 37° 14' 36" East a distance of 28.45 feet; thence South 20° 52' 01" East a distance of 42.60 feet; thence South 08° 20' 27" East a distance of 58.71 feet; thence South 00° 06' 45" West a distance of 45.68 feet; thence South 17° 06' 49" East a distance of 44.13 feet; thence South 12° 16' 41" East a distance of 49.59 feet; thence South 22° 37' 43" East a distance of 35.16 feet; thence South 74° 02' 20" East a distance of 15.52 feet; thence South 88° 55' 42" East a distance of 42.56 feet; thence North 85° 45' 49" East a distance of 37.07 feet to the point of beginning.


Bearings are based on the Oregon Coordinate System, North Zone. Elevations are based on City of Wilsonville vertical datum.

The parcel of land to which this description applies contains 0.097 acres, or 4,225

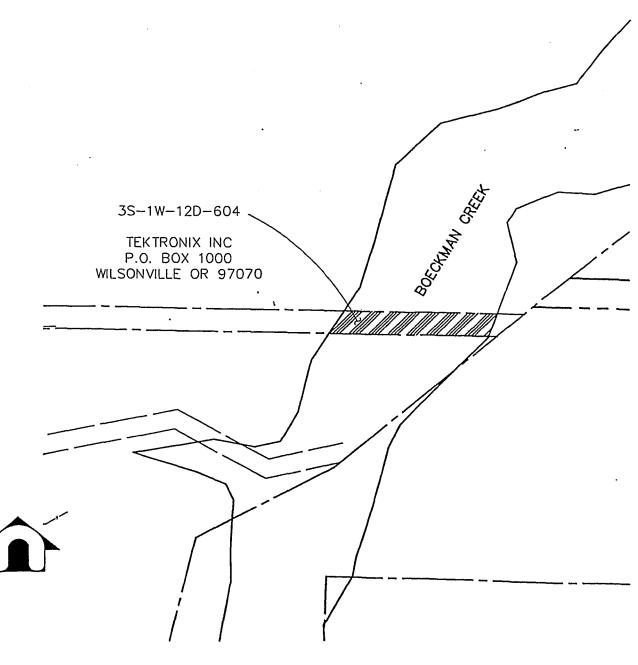
square feet, more or less.

GRA, DEA Inc. 2-26-96 GRA:dlh\o:\project\w\wilx0011\tektroni.leg

DAVID EVANS AND ASSOCIATES, INC.
A PROFESSIONAL SERVICES CONSULTING FIRM



DE





PERMANENT DRAINAGE EASEMENT

PROJECT



DAVID EVANS AND ASSOCIATES, INC. ENGINE SYNTHOLE, HARRING LARGEST AND FORTLAR, OR 97291 (MIRES) - 6845

CANYON CREEK ROAD NORTH TITLE L.I.D. NO. 12-95-ST **TEKTRONIX EXHIBIT** юв ко. DRAWN BY DESIGN BY SCALE DATE 1 . 100 WILX OOII TAS · GRA 2-26-96 WILX0011 L.I.D. No. 12-95-ST Canyon Creek Road North City of Wilsonville, Oregon GRA, DEA Inc. 2-26-96 Parcel(s) 1 Venture Properties Inc. 5000 SW Meadows Dr. Woodburn, OR 97071 Clackamas County Document No. 96-01358

PARCEL 1 - Storm Drainage Easement



A parcel of land lying in the Southwest one-quarter of Section 12, Township 3 South, Range 1 West, W.M., Clackamas County, Oregon and, being a portion of that property conveyed in the Deed to Venture Properties, Inc., recorded January 8, 1996 as Document No. 96-01358, Clackamas County Book of Records; the said parcel being all of that portion of said property, lying along Boeckman Creek. below the 150 foot elevation line described as follows:

Beginning at a point South 88° 52' 36" East a distance of 2.412,25 feet along the South line of said Section 12 and North 72.56 feet from the Southwest corner of said Section 12: thence North 42° 06' 08" East a distance of 32.52 feet; thence North 85° 05' 44" East a distance of 43.11 feet; thence North 17° 27' 50" West a distance of 35.93 feet; thence North 15° 23' 46" West a distance of 45.64 feet; thence North 52° 27' 47" East a distance of 32.24 feet; thence North 46° 43' 22" East a distance of 18.54 feet; thence North 70° 24' 57" West a distance of 36.88 feet; thence North 77° 54' 24" West a distance of 33.79 feet; thence North 22° 04' 51" West a distance of 34.98 feet; thence North 20° 57' 57" West a distance of 33.59 feet; thence North 02° 55' 11" East a distance of 30.89 feet; thence North 44° 42' 55" East a distance of 22.98 feet; thence North 65° 51' 23" East a distance of 38.26 feet; thence North 46° 35' 38" East a distance of 34.81 feet; thence North 57° 58' 05" West a distance of 14.02 feet; thence South 84° 11' 03" West a distance of 29.06 feet; thence North 87° 25' 17" West a distance of 38.82 feet; thence North 69° 37' 49" West a distance of 23.86 feet; Thence North 31° 52' 03" West a distance of 52.82 feet; thence North 06° 51' 08" East a distance of 36.26 feet; thence North 71° 25' 57" West a distance of 38.05 feet; thence North 25° 37' 50" West a distance of 36.25 feet; thence North 00° 24' 09" West a distance of 34.24 feet; thence North 06° 58' 38" West a distance of 55.89 feet; thence North 18° 46' 45" West a distance of 48.90 feet; thence North 27° 42' 08" West a distance of 54.22 feet; thence North 03° 07' 19" West a distance of 57.26 feet; thence North 05° 11' 59" East a distance of 58.35 feet; thence North 08° 07' 54" West a distance of 45.13 feet; thence North 09° 27' 34" East a distance of 32.25 feet; thence North 17° 43' 45" West a distance of 46. 49 feet; thence North 26° 13' 30" West a distance of 38.73 feet; thence North 04° 20' 04" West a distance of 41.77 feet; thence North

DEN

21° 44' 53" East a distance of 50.60 feet; thence North 43° 23' 20" East a distance of 53.40 feet; thence North 14° 10' 03" East a distance of 43.14 feet; thence North 20° 57' 36" East a distance of 48.02 feet; thence North 33° 56' 58" East a distance of 22.27 feet; thence North 23° 20' 59" East a distance of 15.32 feet; thence North 17° 42' 06" East a distance of 46.95 feet; thence North 03° 21' 29" West a distance of 100.12 feet; thence North 29° 51' 09" East a distance of 61.13 feet; thence North 10° 43' 17" East a distance of 21.63 feet; thence North 17° 59' 12" East a distance 37.97 feet; thence North 16° 18' 13" East a distance of 46.92 feet: thence North 14° 02' 29" East a distance of 38.41 feet; thence North 26° 39' 06" East a distance of 29.04 feet; thence North 44° 44' 07" East a distance of 60.62 feet; thence North 45° 22' 12" East a distance of 73.42 feet; thence North 20° 28' 51" East a distance of 88.42 feet; thence North 13° 45' 52" West a distance of 44.50 feet; thence North 32° 40' 49" East a distance of 18.67 feet; thence North 68° 05' 42" East a distance of 49.00 feet; thence South 86° 22' 45" East a distance of 40.18 feet; thence North 73°17' 11" East a distance of 45.29 feet; thence North 62° 22' 57" East a distance of 40.01 feet; thence North 21° 10' 58" East a distance of 40.62 feet; thence North 10° 10' 07" East a distance of 43.63 feet; thence North 38° 45' 07" East a distance of 41.59 feet; thence North 02° 31' 08" East a distance of 44.44 feet; thence North 34° 51' 28" East a distance of 23.38 feet; thence North 66° 34' 20" East a distance of 19.54 feet; thence South 82° 38' 13" East a distance of 31.23 feet; thence North 22° 18' 26" East a distance of 33.11 feet; thence North 15° 14' 45" East a distance of 43.53 feet; thence North 77° 05' 35" East a distance of 13.41 feet; thence South 68° 27' 00" East a distance of 17.31 feet; thence North 75° 12' 00". East a distance of 31.13 feet; thence North 68° 53' 37" West a distance of 10.35 feet; thence North 54° 24' 05" West a distance of 41.09 feet; thence North 67° 06' 43" East a distance of 17.24 feet; thence North 46° 42' 49" West a distance of 27.73 feet; thence North 44° 16' 23" East a distance of 17.94 feet; thence North 63° 20' 52" West a distance of 20.48 feet; thence North 22° 17' 14" West a distance of 23.65 feet; thence North 49° 35' 53" West a distance of 25.21 feet; thence South 88° 53' 59" West a distance of 18.94 feet; thence North 44° 24' 49" West a distance of 45.97 feet; thence South 26° 44' 18" East a distance of 28.31 feet; thence South 03° 28' 44" East a distance of 24.41 feet; thence South 19° 13' 08" East a distance of 19.86 feet; thence South 07° 30' 09" West a distance of 25.12 feet; thence South 25° 00' 06" West a distance of 28.05 feet; thence South 71° 52' 31" West a distance of 38.00 feet; thence South 71° 52' 52" West a distance of 26.16 feet; thence South 41° 05' 51" West a distance of 37.22 feet; thence South 07° 03' 03" West a distance of 49.00 feet; thence South 35° 06' 47" West a distance of 33.10 feet; thence South 40° 12' 08" West a distance of 47.44 feet; thence South 37° 43' 59" West a distance of 44.72 feet; thence South 75° 32' 08" West a distance of 35.03 feet; thence South 68° 23' 27" West a distance of 54.34 feet; thence South 75° 21' 04" West a distance of 65.47 feet; thence South 47° 00' 26" West a distance of 66.14 feet; thence South 15° 18' 23" West a distance of 85.78 feet; thence South 17° 25' 09" West a distance of 53.69 feet; thence South 32° 53' 27" West a

distance of 94.52 feet; thence South 13° 47' 58" West a distance of 58.55 feet; thence South 30° 22' 42" West a distance of 36.48 feet; thence South 78° 13' 43" West a distance of 27.76 feet; thence North 78° 56' 25" West a distance of 42.81 feet; thence South 80° 45' 56" West a distance of 88.41 feet; thence South 72° 50' 16" East a distance of 69.52 feet; thence South 67° 11' 33" East a distance of 35.03 feet; thence South 26° 19' 05" East a distance of 19.03 feet: thence South 03° 33' 38" West a distance of 47.97 feet; thence South 00° 26' 16" East a distance of 42.58 feet; thence South 10° 34' 01" West a distance of 53.24 feet; thence South 08° 27' 57" West a distance of 79.58 feet; thence South 35° 06' 01" West a distance of 47.28 feet; thence South 26° 16' 40" West a distance of 42.63 feet; thence South 49° 02' 28" West a distance of 43.47 feet; thence South 26° 50' 46" West a distance of 42.56 feet; thence South 08° 02' 41" West a distance of 58.36 feet; thence South 11° 21' 44" West a distance of 48.68 feet; thence South 06° 33' 42" East a distance of 43.30 feet; thence South 06° 49' 12" East a distance of 53.50 feet; thence South 12° 18' 12" East a distance of 49.36 feet; thence South 05° 03' 50" East a distance of 55.07 feet; thence South 01° 08' 08" West a distance of 43.10 feet; thence South 07° 22' 01" East a distance of 53.02 feet; thence South 01° 42' 03" West a distance of 57.53 feet; thence South 22° 38' 34" East a distance of 58.01 feet; South 10° 21' 06" West a distance of 19.30 feet; thence South 34° 13' 14" East a distance of 35.43 feet; thence South 09° 23' 33" East a distance of 45.54 feet; thence South 19° 35' 06" East a distance of 57.40 feet; thence South 21° 48' 59" East a distance of 39.31 feet; thence South 29° 09' 01" East a distance of 57.52 feet; thence South 13° 16' 52" East a distance of 30.92 feet; thence South 37° 14' 36" East a distance of 28.45 feet; thence South 20° 52' 01" East a distance of 42.60 feet; thence South 08° 20' 27" East a distance of 58.71 feet; thence South 00° 06' 45" West a distance of 45.68 feet; thence South 17° 06' 49" East a distance of 44.13 feet; thence South 12° 16' 41" East a distance of 49.59 feet; thence South 22° 37' 43" East a distance of 35.16 feet; thence South 74° 02' 20" East a distance of 15.52 feet; thence South 88° 55' 42" East a distance of 42.56 feet; thence North 85° 45' 49" East a distance of 37.07 feet to the point of beginning.

Bearings are based on the Oregon Coordinate System, North Zone. Elevations are based on City of Wilsonville vertical datum.

The parcel of land to which this description applies contains 1.279 acres, or 55,715 square feet, more or less.

GRA, DEA Inc.
2-26-96
GRA:kyg\o:\project\w\wilx0011\venture.leg

DAVID EVANS AND ASSOCIATES, INC. A PROFESSIONAL SERVICES CONSULTING FIRM



Renewal 12/31/97

3S-1W-12-501 VENTURE PROPERTIES INC. 5000 SW MEADOWS RD SUITE 151 LAKE OSWEGO OR 97035



PERMANENT DRAINAGE EASEMENT



CANYON CREEK ROAD NORTH					Ή	
TITLE	L	L.I.D. NO. 12-95-ST				
	VENT	URE	PRO	PERTIES	INC.	
JOB NO.	DRAWN BY	DESIGN	BY	SCALE	DATE	
WILK OOII	TAS	•	GRA	1" * 100'		2-26-96

EXHIBIT G

Page 1 of 3

WILX0011 L.I.D. No. 12-95-ST Canyon Creek Road North City of Wilsonville, Oregon GRA, DEA Inc. 2-26-96 Parcel(s) 1

Choruby, Paul N. 11830 SW Kerr Pkwy Ste 14 Lake Oswego, OR 97035 Clackamas County Document No. 93-54029 3S-1W-12-601



PARCEL 1 - Permanent Drainage Easement

A parcel of land lying in the Southeast one-quarter of Section 12, Township 3 South, Range 1 West, W.M., Clackamas County, Oregon and, being a portion of that property conveyed in the Deed to Paul N. Choruby, recorded July 30, 1993 as Document No. 93-54029, Clackamas County Book of Records; the said parcel being all of that portion of said property lying along Boeckman Creek, below the 150 foot elevation line described as follows:

Beginning at a point South 88° 52' 36" East a distance of 2,412,25 feet along the South line of said Section 12 and North 72.56 feet from the Southwest corner of said Section 12; thence North 42° 06' 08" East a distance of 32,52 feet; thence North 85° 05' 44" East a distance of 43.11 feet; thence North 17° 27' 50" West a distance of 35.93 feet; thence North 15° 23' 46" West a distance of 45.64 feet; thence North 52° 27' 47" East a distance of 32.24 feet; thence North 46° 43' 22" East a distance of 18.54 feet; thence North 70° 24' 57" West a distance of 36.88 feet; thence North 77° 54' 24" West a distance of 33.79 feet; thence North 22° 04' 51" West a distance of 34.98 feet; thence North 20° 57' 57" West a distance of 33.59 feet; thence North 02° 55' 11" East a distance of 30.89 feet; thence North 44° 42' 55" East a distance of 22.98 feet; thence North 65° 51' 23" East a distance of 38.26 feet; thence North 46° 35' 38" East a distance of 34.81 feet; thence North 57° 58' 05" West a distance of 14.02 feet; thence South 84° 11' 03" West a distance of 29.06 feet; thence North 87° 25' 17" West a distance of 38.82 feet; thence North 69° 37' 49" West a distance of 23.86 feet; Thence North 31° 52' 03" West a distance of 52.82 feet; thence North 06° 51' 08" East a distance of 36.26 feet; thence North 71° 25' 57" West a distance of 38.05 feet; thence North 25° 37' 50" West a distance of 36.25 feet; thence North 00° 24' 09" West a distance of 34.24 feet; thence North 06° 58' 38" West a distance of 55.89 feet; thence North 18° 46' 45" West a distance of 48.90 feet; thence North 27° 42' 08" West a distance of 54.22 feet; thence North 03° 07' 19" West a distance of 57.26 feet; thence North 05° 11' 59" East a distance of 58.35 feet; thence North 08° 07' 54" West a distance of 45.13 feet; thence North 09° 27' 34" East a distance of 32.25 feet; thence North 17° 43' 45" West a distance of 46. 49 feet; thence North 26° 13' 30" West a distance of 38.73 feet; thence North 04° 20' 04" West a distance of 41.77 feet; thence North

distance of 48.02 feet; thence North 33° 56' 58" East a distance of 22.27 feet; thence North 23° 20' 59" East a distance of 15.32 feet; thence North 17° 42' 06" East a distance of 46.95 feet; thence North 03° 21' 29" West a distance of 100.12 feet; thence North 29° 51' 09" East a distance of 61.13 feet; thence North 10° 43' 17" East a distance of 21.63 feet; thence North 17° 59' 12" East a distance 37.97 feet; thence North 16° 18' 13" East a distance of 46.92 feet: thence North 14° 02' 29" East a distance of 38.41 feet; thence North 26° 39' 06" East a distance of 29.04 feet; thence North 44° 44' 07" East a distance of 60.62 feet; thence North 45° 22' 12" East a distance of 73.42 feet; thence North 20° 28' 51" East a distance of 88.42 feet; thence North 13° 45' 52" West a distance of 44.50 feet; thence North 32° 40' 49" East a distance of 18.67 feet; thence North 68° 05' 42" East a distance of 49.00 feet; thence South 86° 22' 45" East a distance of 40.18 feet; thence North 73°17' 11" East a distance of 45.29 feet; thence North 62° 22' 57" East a distance of 40.01 feet; thence North 21° 10' 58" East a distance of 40.62 feet; thence North 10° 10' 07" East a distance of 43.63 feet; thence North 38° 45' 07" East a distance of 41.59 feet; thence North 02° 31' 08" East a distance of 44.44 feet; thence North 34° 51' 28" East a distance of 23.38 feet; thence North 66° 34' 20" East a distance of 19.54 feet; thence South 82° 38' 13" East a distance of 31.23 feet; thence North 22° 18' 26" East a distance of 33.11 feet; thence North 15° 14' 45" East a distance of 43.53 feet; thence North 77° 05' 35" East a distance of 13.41 feet; thence South 68° 27' 00" East a distance of 17.31 feet; thence North 75° 12' 00" East a distance of 31.13 feet; thence North 68° 53' 37" West a distance of 10.35 feet; thence North 54° 24' 05" West a distance of 41.09 feet; thence North 67° 06' 43" East a distance of 17.24 feet; thence North 46° 42' 49" West a distance of 27.73 feet; thence North 44° 16' 23" East a distance of 17.94 feet; thence North 63° 20' 52" West a distance of 20.48 feet; thence North 22° 17' 14" West a distance of 23.65 feet; thence North 49° 35' 53" West a distance of 25.21 feet; thence South 88° 53' 59" West a distance of 18.94 feet; thence North 44° 24' 49" West a distance of 45.97 feet; thence South 26° 44' 18" East a distance of 28.31 feet; thence South 03° 28' 44" East a distance of 24.41 feet; thence South 19° 13' 08" East a distance of 19.86 feet; thence South 07° 30' 09" West a distance of 25.12 feet; thence South 25° 00' 06" West a distance of 28.05 feet; thence South 71° 52' 31" West a distance of 38.00 feet; thence South 71° 52' 52" West a distance of 26.16 feet; thence South 41° 05' 51" West a distance of 37.22 feet; thence South 07° 03' 03" West a distance of 49.00 feet; thence South 35° 06' 47" West a distance of 33.10 feet; thence South 40° 12' 08" West a distance of 47.44 feet; thence South 37° 43' 59" West a distance of 44.72 feet; thence South 75° 32' 08" West a distance of 35.03 feet; thence South 68° 23' 27" West a

distance of 54.34 feet; thence South 75° 21' 04" West a distance of 65.47 feet; thence South 47° 00' 26" West a distance of 66.14 feet; thence South 15° 18' 23" West a distance of 85.78 feet; thence South 17° 25' 09" West a distance of 53.69 feet; thence South 32° 53' 27" West a

21° 44' 53" East a distance of 50.60 feet; thence North 43° 23' 20" East a distance of 53.40 feet; thence North 14° 10' 03" East a distance of 43.14 feet; thence North 20° 57' 36" East a



distance of 94.52 feet; thence South 13° 47' 58" West a distance of 58.55 feet; thence South 30° 22' 42" West a distance of 36.48 feet; thence South 78° 13' 43" West a distance of 27.76 feet; thence North 78° 56' 25" West a distance of 42.81 feet; thence South 80° 45' 56" West a distance of 88.41 feet; thence South 72° 50' 16" East a distance of 69.52 feet; thence South 67° 11' 33" East a distance of 35.03 feet; thence South 26° 19' 05" East a distance of 19.03 feet; thence South 03° 33' 38" West a distance of 47.97 feet; thence South 00° 26' 16" East a distance of 42.58 feet; thence South 10° 34' 01" West a distance of 53.24 feet; thence South 08° 27' 57" West a distance of 79.58 feet; thence South 35° 06' 01" West a distance of 47.28 feet; thence South 26° 16' 40" West a distance of 42.63 feet; thence South 49° 02' 28" West a distance of 43.47 feet; thence South 26° 50' 46" West a distance of 42.56 feet; thence South 08° 02' 41" West a distance of 58.36 feet; thence South 11° 21' 44" West a distance of 48.68 feet; thence South 06° 33' 42" East a distance of 43.30 feet; thence South 06° 49' 12" East a distance of 53.50 feet; thence South 12° 18' 12" East a distance of 49.36 feet; thence South 05° 03' 50" East a distance of 55.07 feet; thence South 01° 08' 08" West a distance of 43.10 feet; thence South 07° 22' 01" East a distance of 53.02 feet; thence South 01° 42' 03" West a distance of 57.53 feet; thence South 22° 38' 34" East a distance of 58.01 feet; South 10° 21' 06" West a distance of 19.30 feet; thence South 34° 13' 14" East a distance of 35.43 feet; thence South 09° 23' 33" East a distance of 45.54 feet; thence South 19° 35' 06" East a distance of 57.40 feet; thence South 21° 48' 59" East a distance of 39.31 feet; thence South 29° 09' 01" East a distance of 57.52 feet; thence South 13° 16' 52" East a distance of 30.92 feet; thence South 37° 14' 36" East a distance of 28.45 feet; thence South 20° 52' 01" East a distance of 42.60 feet; thence South 08° 20' 27" East a distance of 58.71 feet; thence South 00° 06' 45" West a distance of 45.68 feet; thence South 17° 06' 49" East a distance of 44.13 feet; thence South 12° 16' 41" East a distance of 49.59 feet; thence South 22° 37' 43" East a distance of 35.16 feet; thence South 74° 02' 20" East a distance of 15.52 feet; thence South 88° 55' 42" East a distance of 42.56 feet; thence North 85° 45' 49" East a distance of 37.07 feet to the point of beginning.

Bearings are based on the Oregon Coordinate System, North Zone. Elevations are based on City of Wilsonville vertical datum.

The parcel of land to which this description applies contains 0.581 acres, or 25,290

square feet, more or less.

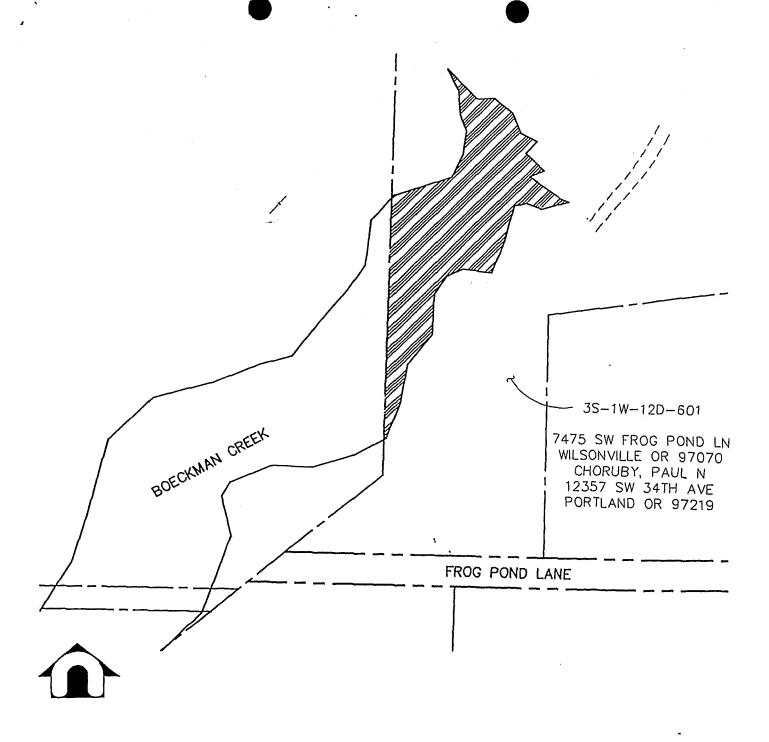
GRA, DEA Inc. 2-26-96 GRA:dlh\o:\project\w\wilx0011\choruby.leg

DAVID EVANS AND ASSOCIATES, INC. A PROFESSIONAL SERVICES CONSULTING FIRM

REGISTERED PROFESSIONAL LAND SURVEYOR

OREGON
JULY 25, 1990
GARY R. ANDERSON

Renewal 12/31/97





PERMANENT DRAINAGE EASEMENT



PROJECT	CANY	ON CREEK	ROAD NO	ORTH	
L.I.D. NO. 12-95-ST					
		CHORUBY	EXHIBIT		
10B HO.	DRAWH BY	DESIGN BY	SCALE	DATE	
WILX COII	TAS	• GRA	J" = 100'	2-26-96	

City of

30000 SW Town Center Loop E Wilsonville, Oregon 97070

> FAX (503) 682-1015 (503) 682-1011

COMMUNITY DEVELOPMENT DEPARTMENT STAFF REPORT & RECOMMENDATION

DATE:

March 4, 1996

TO:

The Honorable Mayor and City Councilors

FROM:

C.J. Sylvester

Urban Renewal Project Manager

SUBJECT: Acquisition of Inundation Easements in Association with Boeckman

Creek Detention Structure

SUMMARY: The Boeckman Creek Detention Structure was designed in 1992. Staff is consolidating its construction with LID 12 public improvements. It is necessary at this time to proceed with easement acquisitions.

RECOMMENDATION: Staff recommends Council adopt the attached resolution authorizing the City to negotiate and acquire the easements necessary for construction of the Boeckman Creek Detention Structure.

DISCUSSION: The Boeckman Creek Detention Structure is designed to regulate storm flow from north of Boeckman Road to the lower reaches of the creek drainage basin.

Staff is integrating construction of this project with construction of LID 12 public improvements. To allow for construction of the structure, acquisition of inundation easements on private property is required. The legal descriptions before you this evening represent acquisitions from seven property owners.

Urban Renewal Project Manager

CJS/bgs

2-24-96

bobbie's folder staff inundation easements

"Serving The Community With Pride"